Noise Analysis Technical Report



U.S. Highway 290 (US 290) / State Highway (SH)
71 West from State Loop 1 (Mopac) to
Ranch-to-Market (RM) 1826 and SH 71 to
Silvermine Drive
Travis County, Texas
CSJ # 0113-08-060 and 0700-03-077
October 2017





The environmental review, consultation, and other actions required by applicable Federal environmental laws for this project are being, or have been, carried-out by TxDOT pursuant to 23 U.S.C. 327 and a Memorandum of Understanding dated December 16, 2014, and executed by FHWA and TxDOT.

Table of Contents

1.	Project Description	1
1.1	Introduction	1
1.2	Existing Facility	1
1.3	Proposed Facility	
(a)	1.3.1 Alternative A	1
(b)	1.3.2 Alternative C	2
1.4	Summary of Purpose and Need	3
1.5	Objectives of this Report	
1.6	Traffic Noise Overview	3
1.7	Results of Traffic Noise Analysis	5
(a)	Alternative A	32
(b)	Alternative C	37

Appendices

Appendix A: Figures 2 and 3

FIGURES

Figure 1. Project Location	2
TABLES	
Table 1. Noise Abatement Criteria	4
Table 2. Traffic Noise Levels dB(A) Leq	6
Table 3. Traffic Noise Barrier Proposal (Preliminary) – Alternative A	36
Table 4. Traffic Noise Barrier Proposal (Preliminary) – Alternative C	41
Table 5. Worst-Case Impact Contour Distances for Alternatives A & C	42

1. **Project Description**

1.1 Introduction

The Texas Department of Transportation (TxDOT) and the Central Texas Regional Mobility Authority (Mobility Authority) are considering implementing mobility improvements to U.S. Highway 290 (US 290) / State Highway (SH) 71 West through Oak Hill (the Oak Hill Parkway). The project corridor extends along US 290 from State Loop 1 (Loop 1 or Mopac) to Ranch-to-Market Road (RM) 1826 for a distance of approximately 6.15 miles with a transition west to Circle Drive. The project also includes the interchange on SH 71 from US 290 to Silvermine Drive, a distance of approximately 1.31 miles. The proposed project corridor occurs within an area that includes the City of Austin (COA), Texas, and its 2-mile extra-territorial jurisdiction (ETJ). The project location is shown on Figure 1.

In October of 2012, Notices of Intent were published in both the Federal Register and the Texas Register indicating TxDOT's intent to prepare a new Environmental Impact Statement (EIS) for the proposed project. Steady population growth in the Austin metropolitan area has caused congestion within the Oak Hill Parkway corridor. This congestion is causing unreliable traffic operations, travel time delays, and a poor level of service along the roadway. It may also affect emergency response and transit times, and connectivity of the project corridor to other Austin metropolitan area roadways and areas west and south of the project area. The purpose of the Oak Hill Parkway project is to improve mobility and operational efficiency; facilitate long-term congestion management in the corridor; and improve safety, emergency response, and transit times.

Following several project team meetings and public involvement activities, several preliminary project design concepts were developed. These concepts were screened against the project's purpose and need and additional measureable elements, including displacements and traffic model peak-period travel times. Following screening and evaluation, two project design concepts showing the greatest benefits and the lowest impacts were selected for development as project Build Alternatives. Alternatives A and C, in addition to the No Build Alternative, will be carried forward for analysis in the Draft EIS. Plan view of the proposed build alternatives will be included once available.

The study area is located west of Austin in Travis County, Texas. The predominant land uses in the vicinity of the study area are rural, developed, commercial, and transportation. The study area follows the proposed right-of-way running from east to west along and within the existing right-of-way of US 290 and SH 71.

1 Oak Hill Parkway September 2017



Figure 1. Project Location

1.2 Existing Facility

The existing facility is comprised of several functional classifications of roadways. SH 71 from the northwest and US 290 from the west converge at a junction, locally known as the "Y," and continue concurrently to Mopac and further east. The portion of US 290/SH 71 from just west of Old Fredericksburg Road to Mopac is a six-lane urban freeway section (three lanes in each direction) with grade-separated interchanges. Frontage roads in this section consist of four to eight lanes (two to four lanes in each direction). There are direct connector ramps connecting US 290/SH 71 mainlanes to the Mopac mainlanes. The US 290/71 mainlanes are 12 feet wide with 10-foot-wide shoulders, and the frontage road lane widths vary from 12 to 14 feet wide.

Between Old Fredericksburg Road and Joe Tanner Lane, US 290/SH 71 transitions from a freeway/frontage road facility to a four- and five-lane urban highway with a mix of curb-and-gutter and roadside ditch drainage features. These lanes are 11 to 12 feet wide and include an intermittent 12-foot center left-turn lane. The existing US 290 roadway section between SH 71 and RM 1826 consists of four 12-foot-wide lanes with turn lanes and 2-foot-wide shoulders.

The existing SH 71 facility is a four-lane rural highway section with two signalized intersections and left-turn lanes which provide access to shopping centers on both sides of the roadway. Lane widths are 12 feet with 2- to 4-foot shoulders within this area. A 12-foot-wide center turn lane occurs from the shopping center drive to south of Scenic Brook Drive.

Pedestrian facilities along this corridor occur intermittently and are absent in some areas. Drainage facilities vary from curb-and-gutter storm sewer systems to roadside ditches and culverts.

1.3 Proposed Facility

The proposed alternatives have been guided by the Capital Area Metropolitan Planning Organization (CAMPO) 2040 Regional Transportation Plan (RTP), the regional transportation plan covering the corridor (CAMPO 2015). The CAMPO 2040 Plan shows the corridor as a principal arterial / tolled facility with non-tolled access roads. The proposed project is being developed in conjunction with the Mobility Authority. The two build alternatives would be expected to have tolled mainlanes, unless funding from another source becomes available to construct the proposed project.

(a) 1.3.1 Alternative A

Alternative A is a conventional controlled-access highway with frontage roads. New construction on roadway improvements would begin just east of Joe Tanner Lane where the existing mainlanes transition to an urban highway. With Alternative A, the mainlanes would be

1

Oak Hill Parkway September 2017

elevated over William Cannon Drive, and the westbound mainlanes and frontage road would be located north of Williamson Creek. The mainlanes would be depressed under SH 71 and direct connectors would be provided, connecting eastbound SH 71 with US 290, and westbound US 290 to SH 71. The number of mainlanes would vary from four near William Cannon Drive to two near the western project extent. Grade-separated intersections would be constructed at Convict Hill Road, RM 1826, Scenic Brook Drive, and Circle Drive (Southview Road). Mainlanes would generally be 12 feet wide with 10-foot shoulders. Texas turnarounds, which allow vehicles traveling on a frontage road to U-turn onto the opposite frontage road, would be constructed on US 290 frontage roads at Scenic Brook Drive, RM 1826, Convict Hill Drive, and William Cannon Drive.

Along SH 71, the direct connector ramps would extend past Scenic Brook Drive where the mainlanes would then transition to a five-lane (three lanes northbound, two lanes southbound) rural highway with Texas turnarounds at the Shopping Center driveway, Scenic Brook Drive, and at two locations between Scenic Brook Drive and Silvermine Drive (the turnaround closest to Silvermine Drive would be one direction only, the northbound to southbound lanes).

Bicycle and pedestrian facilities would be provided via a shared use path (SUP) and/or sidewalks along the entire project length. Two upstream detention ponds would be constructed with Alternative A. One would be south of SH 71 and west of Covered Bridge Drive; the other would be northeast of SH 71, west of the intersection of Old Bee Caves Road and Sunset Ridge.

Approximately 74.58 acres of new right-of-way would be required to construct Alternative A.

(b) 1.3.2 Alternative C

Alternative C is a controlled-access highway with frontage roads. Construction of roadway improvements would begin just east of Joe Tanner Lane where the existing mainlanes transition to an urban highway. With Alternative C, the mainlanes would be elevated over William Cannon Drive, with eastbound and westbound mainlanes located north of Williamson Creek. The frontage roads would be along the existing highway and the mainlanes would remain elevated over the intersection with SH 71. In the area west of SH 71 on US 290, Alternatives A and C share the same design, and grade-separated intersections would be constructed at Convict Hill Road, RM 1826, Scenic Brook Drive, and Circle Drive (Southview Road). Direct Connectors would allow drivers to access westbound SH 71 and eastbound US 290. US 290 would generally consist of two to four 12-foot lanes with 10-foot shoulders. Texas turnarounds would be constructed on US 290 at Scenic Brook Drive, RM 1826, Convict Hill Road, and US 71.

Along SH 71, the direct connector ramps would extend past Scenic Brook Drive where the mainlanes would transition to a five-lane (three lanes northbound, two lanes southbound) rural highway. Texas turnarounds would be present on SH 71 at US 290 (southbound to northbound lanes only), Scenic Brook Drive (southbound to northbound lanes only), and at two locations between Scenic Brook Drive and Silvermine Drive (the turnaround closest to Silvermine Drive would be one direction only: northbound to southbound lanes).

The bicycle and pedestrian facilities and two upstream detention ponds previously described in Alternative A would also be constructed with Alternative C. Approximately 75.19 acres of new right-of-way would be required for construction of Alternative C.

1.4 Summary of Purpose and Need

The purpose of the proposed project is to improve mobility and operational efficiency, facilitate long-term congestion management in the corridor by accommodating the movement of people and goods for multiple modes of travel, and to improve safety and emergency response within the corridor. The need for the proposed project stems from congestion within the corridor brought on by steady population growth in the Austin metropolitan area. This congestion is creating unreliable travel and emergency response times.

1.5 Objectives of this Report

The purpose of this technical report is to present the findings of the noise analysis that was performed for the proposed project. This analysis was accomplished in accordance with TxDOT's (FHWA approved) Guidelines for Analysis and Abatement of Roadway Traffic Noise (April 2011).

1.6 Traffic Noise Overview

Sound from highway traffic is generated primarily from a vehicle's tires, engine and exhaust. It is commonly measured in decibels and is expressed as "dB."

Sound occurs over a wide range of frequencies. However, not all frequencies are detectable by the human ear; therefore, an adjustment is made to the high and low frequencies to approximate the way an average person hears traffic sounds. This adjustment is called A-weighting and is expressed as "dB(A)".

Also, because traffic sound levels are never constant due to the changing number, type and speed of vehicles, a single value is used to represent the average or equivalent sound level and is expressed as "Leq".

The traffic noise analysis typically includes the following elements:

Identification of land use activity areas that might be impacted by traffic noise

- Determination of existing noise levels
- Prediction of future noise levels
- Identification of possible noise impacts
- Consideration and evaluation of measures to reduce noise impacts

The FHWA has established the Noise Abatement Criteria (NAC) listed in **Table 1** for various land use activity areas that are used as one of two means to determine when a traffic noise impact would occur.

Table 1. Noise Abatement Criteria

Activity Category	dB(A) Leq	Description of Activity Category
Α	57 (exterior)	Lands on which serenity and quiet are of extraordinary significance and serve an important public need and where the preservation of those qualities is essential if the area is to continue to serve its intended purpose.
В	67 (exterior)	Residential.
С	67 (exterior)	Active sport areas, amphitheaters, auditoriums, campgrounds, cemeteries, day care centers, hospitals, libraries, medical facilities, parks, picnic areas, places of worship, playgrounds, public meeting rooms, public or nonprofit institutional structures, radio studios, recording studios, recreation areas, Section 4(f) sites, schools, television studios, trails, and trail crossings.
D	52 (interior)	Auditoriums, day care centers, hospitals, libraries, medical facilities, places of worship, public meeting rooms, public or nonprofit institutional structures, radio studios, recording studios, schools, and television studios.
E	72 (exterior)	Hotels, motels, offices, restaurants/bars, and other developed lands, properties, or activities not included in A-D or F.
F		Agricultural, airports, bus yards, emergency services, industrial, logging, maintenance facilities, manufacturing, mining, rail yards, retail facilities,

Oak Hill Parkway

	shipyards, utilities (water resources, water treatment, electrical), and warehousing.
G	 Undeveloped lands that are not permitted.

A noise impact occurs when either the absolute or relative criterion is met.

Absolute criterion: The predicted noise level at a receiver approaches, equals, or exceeds the NAC. Approach is defined as 1 dB(A) below the NAC. For example, a noise impact would occur at a Category B residence if the noise level is predicted to be 66 dB(A) or above.

Relative criterion: The predicted noise level substantially exceeds the existing noise level at a receiver even though the predicted noise level does not approach, equal, or exceed the NAC. Substantially exceeds is defined as more than 10 dB(A). For example, a noise impact would occur at a Category B residence if the existing noise level is 54 dB(A) and the predicted noise level is 65 dB(A) (11dB(A) increase).

When a traffic noise impact occurs, noise-abatement measures must be considered. A noise-abatement measure is any positive action taken to reduce the impact of traffic noise on an activity area.

The FHWA traffic noise modeling software was used to calculate existing and predicted traffic noise levels. The model primarily considers the number, type and speed of vehicles; highway alignment and grade; cuts, fills and natural berms; surrounding terrain features; and the locations of activity areas likely to be impacted by the associated traffic noise.

1.7 Results of Traffic Noise Analysis

Existing and predicted traffic noise levels were modeled at receiver locations (**Table 2** and **Figures 2 and 3**) that represent the land use activity areas adjacent to the proposed project that might be impacted by traffic noise and potentially benefit from feasible and reasonable noise abatement.

Oak Hill Parkway September 2017

5

Table 2. Traffic Noise Levels dB(A) Leq

	Tuble 2	i mamo	10.00 2010	JIS GD(A) LC	-					
Representative Receiver	NAC	NAC	Existing	Alt	ternative A		Alternative C			
(description)(represents)	Category	Level	2013	Predicted 2040	Change (+/-)	Noise Impact	Predicted 2040	Change (+/-)	Noise Impact	
R1 (single-family residence) (1)	В	67	68	69	+1	YES	68	0	YES	
R2-1 (apartment floor 1) (2)	В	67	59	62	+3	NO	60	+1	NO	
R2-2 (apartment floor 2) (2)	В	67	62	65	+3	NO	63	+1	NO	
R2-3 (apartment floor 3) (2)	В	67	63	66	+3	YES	64	+1	NO	
R3 (dog park) (1)	С	67	64	67	+3	YES	65	+1	NO	
R4 (dog park) (1)	С	67	62	66	+4	YES	64	+2	NO	
R5 (single-family residence) (1)	В	67	66	70	+4	YES	68	+2	YES	
R6 (single-family residence) (1)	В	67	62	66	+4	YES	64	+2	NO	
R7 (single-family residence) (1)	В	67	65	69	+4	YES	67	+2	YES	
R8 (single-family residence) (1)	В	67	63	67	+4	YES	65	+2	NO	
R9 (single-family residence) (1)	В	67	64	68	+4	YES	66	+2	YES	
R10 (single-family residence) (1)	В	67	70	75	+5	YES	72	+2	YES	
R11 (single-family residence) (1)	В	67	57	60	+3	NO	59	+2	NO	
R12 (single-family residence) (1)	В	67	61	63	+2	NO	62	+1	NO	
R13 (single-family residence) (1)	В	67	61	63	+2	NO	62	+1	NO	
R14 (event center) (1)	E	72	68	72	+4	YES	70	+2	NO	
R15 (restaurant) (1)	Е	72	68	70	+2	NO	69	+1	NO	

Democratative Describes	NAC	NAC	F	Alt	ternative A		Alternative C			
Representative Receiver (description)(represents)	NAC Category	NAC Level	Existing 2013	Predicted 2040	Change (+/-)	Noise Impact	Predicted 2040	Change (+/-)	Noise Impac	
R16 (single-family residence) (1)	В	67	56	57	+1	NO	56	0	NO	
R17 (single-family residence) (1)	В	67	55	57	+2	NO	56	+1	NO	
R18 (church) (1)	D	52	43	46	+3	NO	44	+1	NO	
R19 (single-family residence) (1)	В	67	64	66	+2	YES	65	+1	NO	
R20 (single-family residence) (1)	В	67	58	61	+3	NO	60	+2	NO	
R21 (single-family residence) (1)	В	67	56	58	+2	NO	57	+1	NO	
R22 (single-family residence) (1)	В	67	56	58	+2	NO	57	+1	NO	
R23 (single-family residence) (1)	В	67	56	58	+2	NO	58	+2	NO	
R24 (single-family residence) (1)	В	67	59	61	+2	NO	61	+2	NO	
R25 (single-family residence) (1)	В	67	63	65	+2	NO	65	+2	NO	
R26 (single-family residence) (1)	В	67	65	67	+2	YES	67	+2	YES	
R27 (single-family residence) (1)	В	67	63	56	-7	NO	60	-3	NO	
R28 (single-family residence) (1)	В	67	58	53	-5	NO	57	-1	NO	
R29 (single-family residence) (1)	В	67	58	53	-5	NO	56	-2	NO	
R30 (single-family residence) (1)	В	67	57	52	-5	NO	55	-2	NO	
R31 (home-based pre-school) (1)	B/C	67	63	55	-8	NO	59	-4	NO	
R32 (single-family residence) (1)	В	67	64	56	-8	NO	61	-3	NO	
R33 (single-family residence) (1)	В	67	56	52	-4	NO	56	0	NO	

Denves autotive Description	NAO	NAO	F 11.00 a	Alt	ternative A		Alternative C			
Representative Receiver (description)(represents)	NAC Category	NAC Level	Existing 2013	Predicted 2040	Change (+/-)	Noise Impact	Predicted 2040	Change (+/-)	Noise Impac	
R34 (single-family residence) (1)	В	67	61	63	+2	NO	64	+3	NO	
R35 (single-family residence) (1)	В	67	56	56	0	NO	58	+2	NO	
R36 (single-family residence) (1)	В	67	68	67	-1	YES	68	0	YES	
R37 (single-family residence) (1)	В	67	57	56	-1	NO	59	+2	NO	
R38 (single-family residence) (1)	В	67	59	57	-2	NO	59	0	NO	
R39 (single-family residence) (1)	В	67	64	62	-2	NO	61	-3	NO	
R40 (school) (1)	С	67	64	62	-2	NO	62	-2	NO	
R41 (single-family residence) (1)	В	67	59	58	-1	NO	57	-2	NO	
R42 (single-family residence) (1)	В	67	59	58	-1	NO	57	-2	NO	
R43-1 (apartment floor 1) (2)	В	67	61	59	-2	NO	59	-2	NO	
R43-2 (apartment floor 2) (2)	В	67	63	62	-1	NO	62	-1	NO	
R43-3 (apartment floor 3) (2)	В	67	64	63	-1	NO	63	-1	NO	
R44 (single-family residence) (1)	В	67	56	57	+1	NO	57	+1	NO	
R45 (single-family residence) (1)	В	67	56	58	+2	NO	57	+1	NO	
R46 (single-family residence) (1)	В	67	57	59	+2	NO	58	+1	NO	
R47 (single-family residence) (1)	В	67	58	60	+2	NO	59	+1	NO	
R48 (single-family residence) (1)	В	67	59	61	+2	NO	60	+1	NO	
R49 (single-family residence) (1)	В	67	59	61	+2	NO	60	+1	NO	

Daniel and the Daniel	NAC	NAC	F	Alt	ternative A		Alt	ernative C	
Representative Receiver (description)(represents)	NAC Category	NAC Level	Existing 2013	Predicted 2040	Change (+/-)	Noise Impact	Predicted 2040	Change (+/-)	Noise Impac
R50 (single-family residence) (1)	В	67	59	60	+1	NO	59	0	NO
R51 (single-family residence) (1)	В	67	59	61	+2	NO	60	+1	NO
R52 (single-family residence) (1)	В	67	57	59	+2	NO	58	+1	NO
R53 (single-family residence) (1)	В	67	58	59	+1	NO	58	0	NO
R54 (single-family residence) (1)	В	67	60	61	+1	NO	60	0	NO
R55 (single-family residence) (1)	В	67	60	61	+1	NO	60	0	NO
R56 (single-family residence) (1)	В	67	59	60	+1	NO	59	0	NO
R57 (single-family residence) (1)	В	67	59	60	+1	NO	59	0	NO
R58 (church) (1)	D	52	47	47	0	NO	48	+1	NO
R59 (single-family residence) (1)	В	67	63	63	0	NO	62	-1	NO
R60 (single-family residence) (1)	В	67	63	63	0	NO	62	-1	NO
R61 (single-family residence) (1)	В	67	60	61	+1	NO	60	0	NO
R62 (single-family residence) (1)	В	67	59	60	+1	NO	59	0	NO
R63 (single-family residence) (1)	В	67	58	59	+1	NO	58	0	NO
R64 (single-family residence) (1)	В	67	56	57	+1	NO	56	0	NO
R65 (single-family residence) (1)	В	67	57	58	+1	NO	57	0	NO
R66 (single-family residence) (1)	В	67	56	57	+1	NO	56	0	NO
R67 (single-family residence) (1)	В	67	60	61	+1	NO	60	0	NO

Democratative Describes	NAC	NAC		Alt	ternative A		Alternative C			
Representative Receiver (description)(represents)	NAC Category	NAC Level	Existing 2013	Predicted 2040	Change (+/-)	Noise Impact	Predicted 2040	Change (+/-)	Noise Impact	
R68 (single-family residence) (1)	В	67	61	61	0	NO	61	0	NO	
R69 (single-family residence) (1)	В	67	61	61	0	NO	61	0	NO	
R70 (single-family residence) (1)	В	67	60	60	0	NO	60	0	NO	
R71 (single-family residence) (1)	В	67	61	60	-1	NO	60	-1	NO	
R72 (single-family residence) (1)	В	67	61	61	0	NO	61	0	NO	
R73 (single-family residence) (1)	В	67	57	58	+1	NO	57	0	NO	
R74 (single-family residence) (1)	В	67	57	58	+1	NO	58	+1	NO	
R75 (single-family residence) (1)	В	67	57	58	+1	NO	58	+1	NO	
R76 (single-family residence) (1)	В	67	57	57	0	NO	57	0	NO	
R77 (single-family residence) (1)	В	67	57	58	+1	NO	58	+1	NO	
R78 (single-family residence) (1)	В	67	57	58	+1	NO	58	+1	NO	
R79 (single-family residence) (1)	В	67	58	58	0	NO	58	0	NO	
R80 (single-family residence) (1)	В	67	61	61	0	NO	61	0	NO	
R81 (single-family residence) (1)	В	67	68	66	-2	YES	67	-1	YES	
R82 (single-family residence) (1)	В	67	68	67	-1	YES	68	0	YES	
R83 (single-family residence) (1)	В	67	61	60	-1	NO	60	-1	NO	
R84 (single-family residence) (1)	В	67	61	60	-1	NO	60	-1	NO	
R85 (single-family residence) (1)	В	67	61	60	-1	NO	60	-1	NO	

Representative Receiver	NAC	NAO	F. 1. 1. 1.	Alt	ternative A		Alternative C		
(description)(represents)	NAC Category	NAC Level	Existing 2013	Predicted 2040	Change (+/-)	Noise Impact	Predicted 2040	Change (+/-)	Noise Impac
R86 (single-family residence) (1)	В	67	57	57	0	NO	57	0	NO
R87 (single-family residence) (1)	В	67	57	57	0	NO	57	0	NO
R88 (single-family residence) (1)	В	67	57	56	-1	NO	56	-1	NO
R89 (single-family residence) (1)	В	67	59	58	-1	NO	58	-1	NO
R90 (single-family residence) (1)	В	67	60	59	-1	NO	59	-1	NO
R91 (single-family residence) (1)	В	67	68	66	-2	YES	66	-2	YES
R92 (single-family residence) (1)	В	67	65	62	-3	NO	62	-3	NO
R93 (single-family residence) (1)	В	67	58	56	-2	NO	56	-2	NO
R94 (single-family residence) (1)	В	67	56	55	-1	NO	55	-1	NO
R95-1 (apartment floor 1) (64)	В	67	67	67	0	YES	67	0	YES
R95-2 (apartment floor 2) (64)	В	67	69	69	0	YES	69	0	YES
R96 (single-family residence) (1)	В	67	67	64	-3	NO	64	-3	NO
R97 (single-family residence) (1)	В	67	62	59	-3	NO	59	-3	NO
R98 (single-family residence) (1)	В	67	66	64	-2	NO	64	-2	NO
R99 (single-family residence) (1)	В	67	68	69	+1	YES	69	+1	YES
R100 (church) (1)	D	52	48	45	-3	NO	45	-3	NO
R101 (church) (1)	С	67	61	58	-3	NO	58	-3	NO
R102-1 (apartment floor 1) (24)	В	67	62	58	-4	NO	58	-4	NO

Denversentative Description	NAC	NAC	Eviation	Alt	ternative A		Alternative C		
Representative Receiver (description)(represents)	Category	NAC Level	Existing 2013	Predicted 2040	Change (+/-)	Noise Impact	Predicted 2040	Change (+/-)	Noise Impac
R102-2 (apartment floor 2) (24)	В	67	64	61	-3	NO	61	-3	NO
R103-1 (apartment floor 1) (2)	В	67	57	54	-3	NO	54	-3	NO
R103-2 (apartment floor 2) (2)	В	67	61	57	-4	NO	57	-4	NO
R104 (mobile home community) (77)	В	67	69	65	-4	NO	66	-3	YES
R105 (single-family residence) (1)	В	67	59	57	-2	NO	57	-2	NO
R106 (single-family residence) (1)	В	67	56	55	-1	NO	55	-1	NO
R107 (single-family residence) (1)	В	67	56	55	-1	NO	55	-1	NO
R108 (restaurant) (1)	E	72	63	63	0	NO	62	-1	NO
R109 (single-family residence) (1)	В	67	74	72	-2	YES	71	-3	YES
R110 (church) (1)	D	52	41	43	+2	NO	43	+2	NO
R111 (single-family residence) (1)	В	67	63	65	+2	NO	63	0	NO
R112 (single-family residence) (1)	В	67	62	63	+1	NO	62	0	NO
R113 (single-family residence) (1)	В	67	62	63	+1	NO	62	0	NO
R114 (ymca) (1)	С	67	70	67	-3	YES	68	-2	YES
R115 (single-family residence) (1)	В	67	62	61	-1	NO	62	0	NO
R116 (single-family residence) (1)	В	67	62	61	-1	NO	62	0	NO
R117 (single-family residence) (1)	В	67	62	61	-1	NO	62	0	NO
R118 (single-family residence) (1)	В	67	62	61	-1	NO	62	0	NO

Democratica Descion	NAG	NAO	Eviation	Alt	ternative A		Alternative C		
Representative Receiver (description)(represents)	NAC Category	NAC Level	Existing 2013	Predicted 2040	Change (+/-)	Noise Impact	Predicted 2040	Change (+/-)	Noise Impact
R119 (single-family residence) (1)	В	67	62	61	-1	NO	62	0	NO
R120 (single-family residence) (1)	В	67	62	61	-1	NO	62	0	NO
R121 (single-family residence) (1)	В	67	62	61	-1	NO	62	0	NO
R122 (single-family residence) (1)	В	67	62	61	-1	NO	62	0	NO
R123 (single-family residence) (1)	В	67	62	60	-2	NO	63	+1	NO
R124 (single-family residence) (1)	В	67	62	61	-1	NO	62	0	NO
R125 (single-family residence) (1)	В	67	62	61	-1	NO	63	+1	NO
R126 (school) (1)	С	67	67	65	-2	NO	68	+1	YES
R127 (single-family residence) (1)	В	67	63	62	-1	NO	64	+1	NO
R128 (single-family residence) (1)	В	67	62	60	-2	NO	63	+1	NO
R129 (single-family residence) (1)	В	67	63	62	-1	NO	64	+1	NO
R130 (single-family residence) (1)	В	67	62	61	-1	NO	64	+2	NO
R131 (single-family residence) (1)	В	67	62	61	-1	NO	63	+1	NO
R132 (single-family residence) (1)	В	67	60	63	+3	NO	61	+1	NO
R133 (single-family residence) (1)	В	67	61	63	+2	NO	62	+1	NO
R134 (single-family residence) (1)	В	67	59	62	+3	NO	60	+1	NO
R135 (single-family residence) (1)	В	67	67	70	+3	YES	68	+1	YES
R136 (single-family residence) (1)	В	67	65	69	+4	YES	67	+2	YES

Donyocontotive Descrives	NAC	NAO	Cylotina	Alt	ternative A		Alternative C		
Representative Receiver (description)(represents)	NAC Category	NAC Level	Existing 2013	Predicted 2040	Change (+/-)	Noise Impact	Predicted 2040	Change (+/-)	Noise Impact
R137 (single-family residence) (1)	В	67	55	58	+3	NO	56	+1	NO
R138 (single-family residence) (1)	В	67	58	61	+3	NO	59	+1	NO
R139 (single-family residence) (1)	В	67	59	61	+2	NO	60	+1	NO
R140 (single-family residence) (1)	В	67	56	59	+3	NO	57	+1	NO
R141 (single-family residence) (1)	В	67	61	61	0	NO	61	0	NO
R142 (single-family residence) (1)	В	67	60	61	+1	NO	61	+1	NO
R143 (single-family residence) (1)	В	67	62	63	+1	NO	62	0	NO
R144 (single-family residence) (1)	В	67	61	63	+2	NO	62	+1	NO
R145 (single-family residence) (1)	В	67	61	62	+1	NO	61	0	NO
R146 (single-family residence) (1)	В	67	62	66	+4	YES	64	+2	NO
R147 (single-family residence) (1)	В	67	62	66	+4	YES	64	+2	NO
R148 (single-family residence) (1)	В	67	62	66	+4	YES	65	+3	NO
R149 (single-family residence) (1)	В	67	62	66	+4	YES	64	+2	NO
R150 (single-family residence) (1)	В	67	62	66	+4	YES	64	+2	NO
R151 (single-family residence) (1)	В	67	62	66	+4	YES	65	+3	NO
R152 (single-family residence) (1)	В	67	63	67	+4	YES	65	+2	NO
R153 (single-family residence) (1)	В	67	64	67	+3	YES	66	+2	YES
R154 (single-family residence) (1)	В	67	65	68	+3	YES	66	+1	YES

Democratica Descinar	NAC	NAO	Eviations	Alt	ternative A		Alt	ernative C	
Representative Receiver (description)(represents)	NAC Category	NAC Level	Existing 2013	Predicted 2040	Change (+/-)	Noise Impact	Predicted 2040	Change (+/-)	Noise Impact
R155 (single-family residence) (1)	В	67	64	68	+4	YES	66	+2	YES
R156 (single-family residence) (1)	В	67	64	68	+4	YES	66	+2	YES
R157 (single-family residence) (1)	В	67	63	67	+4	YES	65	+2	NO
R158 (single-family residence) (1)	В	67	63	67	+4	YES	65	+2	NO
R159 (single-family residence) (1)	В	67	63	67	+4	YES	65	+2	NO
R160 (single-family residence) (1)	В	67	64	68	+4	YES	66	+2	YES
R161 (single-family residence) (1)	В	67	63	66	+3	YES	65	+2	NO
R162 (single-family residence) (1)	В	67	63	66	+3	YES	65	+2	NO
R163 (single-family residence) (1)	В	67	62	65	+3	NO	65	+3	NO
R164 (single-family residence) (1)	В	67	62	65	+3	NO	65	+3	NO
R165 (single-family residence) (1)	В	67	62	65	+3	NO	65	+3	NO
R166 (single-family residence) (1)	В	67	63	66	+3	YES	66	+3	YES
R167 (single-family residence) (1)	В	67	64	66	+2	YES	67	+3	YES
R168 (single-family residence) (1)	В	67	63	66	+3	YES	67	+4	YES
R169 (single-family residence) (1)	В	67	60	62	+2	NO	64	+4	NO
R170 (single-family residence) (1)	В	67	58	60	+2	NO	59	+1	NO
R171 (single-family residence) (1)	В	67	57	60	+3	NO	58	+1	NO
R172 (single-family residence) (1)	В	67	57	60	+3	NO	59	+2	NO

Democratics Description	NAC	NAC	Eviations	Alt	ternative A		Alt	ernative C	
Representative Receiver (description)(represents)	NAC Category		Existing 2013	Predicted 2040	Change (+/-)	Noise Impact	Predicted 2040	Change (+/-)	Noise Impact
R173 (single-family residence) (1)	В	67	57	60	+3	NO	59	+2	NO
R174 (single-family residence) (1)	В	67	58	60	+2	NO	59	+1	NO
R175 (single-family residence) (1)	В	67	57	60	+3	NO	59	+2	NO
R176 (single-family residence) (1)	В	67	56	58	+2	NO	58	+2	NO
R177 (single-family residence) (1)	В	67	56	58	+2	NO	57	+1	NO
R178 (single-family residence) (1)	В	67	56	58	+2	NO	58	+2	NO
R179 (single-family residence) (1)	В	67	56	58	+2	NO	58	+2	NO
R180 (single-family residence) (1)	В	67	58	60	+2	NO	59	+1	NO
R181 (single-family residence) (1)	В	67	57	59	+2	NO	58	+1	NO
R182 (single-family residence) (1)	В	67	57	59	+2	NO	58	+1	NO
R183 (single-family residence) (1)	В	67	57	59	+2	NO	58	+1	NO
R184 (single-family residence) (1)	В	67	56	59	+3	NO	57	+1	NO
R185 (single-family residence) (1)	В	67	57	59	+2	NO	58	+1	NO
R186 (single-family residence) (1)	В	67	56	59	+3	NO	58	+2	NO
R187 (single-family residence) (1)	В	67	57	59	+2	NO	58	+1	NO
R188 (single-family residence) (1)	В	67	57	59	+2	NO	58	+1	NO
R189 (single-family residence) (1)	В	67	55	57	+2	NO	56	+1	NO
R190 (single-family residence) (1)	В	67	55	57	+2	NO	56	+1	NO

Denvescontetive Descrive-	NAC	NAC	Cylotin	Alt	ternative A		Alt	ernative C	
Representative Receiver (description)(represents)	Category	Level	Existing 2013	Predicted 2040	Change (+/-)	Noise Impact	Predicted 2040	Change (+/-)	Noise Impact
R191 (single-family residence) (1)	В	67	55	58	+3	NO	57	+2	NO
R192 (single-family residence) (1)	В	67	54	56	+2	NO	56	+2	NO
R193 (single-family residence) (1)	В	67	54	55	+1	NO	55	+1	NO
R194 (single-family residence) (1)	В	67	55	57	+2	NO	58	+3	NO
R195 (single-family residence) (1)	В	67	55	57	+2	NO	58	+3	NO
R196 (single-family residence) (1)	В	67	56	57	+1	NO	59	+3	NO
R197 (single-family residence) (1)	В	67	54	56	+2	NO	57	+3	NO
R198 (single-family residence) (1)	В	67	54	55	+1	NO	56	+2	NO
R199 (single-family residence) (1)	В	67	53	55	+2	NO	56	+3	NO
R200 (single-family residence) (1)	В	67	54	56	+2	NO	57	+3	NO
R201 (single-family residence) (1)	В	67	55	57	+2	NO	58	+3	NO
R202 (single-family residence) (1)	В	67	56	58	+2	NO	59	+3	NO
R203 (single-family residence) (1)	В	67	58	60	+2	NO	61	+3	NO
R204 (single-family residence) (1)	В	67	58	60	+2	NO	62	+4	NO
R205 (single-family residence) (1)	В	67	58	61	+3	NO	62	+4	NO
R206 (single-family residence) (1)	В	67	59	62	+3	NO	63	+4	NO
R207 (single-family residence) (1)	В	67	58	62	+4	NO	63	+5	NO
R208 (single-family residence) (1)	В	67	59	62	+3	NO	63	+4	NO

Barres and the Barrelon	NAC		Finter	Alt	ternative A		Alternative C			
Representative Receiver (description)(represents)	NAC Category	NAC Level	Existing 2013	Predicted 2040	Change (+/-)	Noise Impact	Predicted 2040	Change (+/-)	Noise Impact	
R209 (single-family residence) (1)	В	67	59	63	+4	NO	64	+5	NO	
R210 (single-family residence) (1)	В	67	59	63	+4	NO	64	+5	NO	
R211 (single-family residence) (1)	В	67	60	64	+4	NO	65	+5	NO	
R212 (single-family residence) (1)	В	67	61	65	+4	NO	67	+6	YES	
R213 (single-family residence) (1)	В	67	62	67	+5	YES	69	+7	YES	
R214 (single-family residence) (1)	В	67	54	56	+2	NO	57	+3	NO	
R215 (single-family residence) (1)	В	67	55	57	+2	NO	58	+3	NO	
R216 (single-family residence) (1)	В	67	55	57	+2	NO	58	+3	NO	
R217 (single-family residence) (1)	В	67	55	58	+3	NO	59	+4	NO	
R218 (single-family residence) (1)	В	67	55	58	+3	NO	59	+4	NO	
R219 (single-family residence) (1)	В	67	55	58	+3	NO	59	+4	NO	
R220 (single-family residence) (1)	В	67	55	58	+3	NO	59	+4	NO	
R221 (single-family residence) (1)	В	67	56	58	+2	NO	60	+4	NO	
R222 (single-family residence) (1)	В	67	58	59	+1	NO	62	+4	NO	
R223 (single-family residence) (1)	В	67	59	60	+1	NO	63	+4	NO	
R224 (single-family residence) (1)	В	67	61	62	+1	NO	64	+3	NO	
R225 (single-family residence) (1)	В	67	62	63	+1	NO	66	+4	YES	
R226 (single-family residence) (1)	В	67	54	56	+2	NO	57	+3	NO	

December 11 to December 1	NAC		Existing	Alt	ternative A		Alternative C			
Representative Receiver (description)(represents)	NAC Category	NAC Level	2013	Predicted 2040	Change (+/-)	Noise Impact	Predicted 2040	Change (+/-)	Noise Impact	
R227 (single-family residence) (1)	В	67	54	56	+2	NO	57	+3	NO	
R228 (single-family residence) (1)	В	67	53	55	+2	NO	56	+3	NO	
R229 (single-family residence) (1)	В	67	55	56	+1	NO	58	+3	NO	
R230 (single-family residence) (1)	В	67	57	58	+1	NO	60	+3	NO	
R231 (single-family residence) (1)	В	67	54	55	+1	NO	57	+3	NO	
R232 (single-family residence) (1)	В	67	56	57	+1	NO	59	+3	NO	
R233 (single-family residence) (1)	В	67	56	56	0	NO	58	+2	NO	
R234 (single-family residence) (1)	В	67	59	65	+6	NO	67	+8	YES	
R235 (single-family residence) (1)	В	67	57	60	+3	NO	63	+6	NO	
R236 (single-family residence) (1)	В	67	55	56	+1	NO	59	+4	NO	
R237 (single-family residence) (1)	В	67	53	54	+1	NO	57	+4	NO	
R238 (single-family residence) (1)	В	67	59	66	+7	YES	67	+8	YES	
R239 (single-family residence) (1)	В	67	56	61	+5	NO	63	+7	NO	
R240 (single-family residence) (1)	В	67	54	58	+4	NO	59	+5	NO	
R241 (single-family residence) (1)	В	67	53	56	+3	NO	58	+5	NO	
R242 (single-family residence) (1)	В	67	58	63	+5	NO	64	+6	NO	
R243 (single-family residence) (1)	В	67	55	59	+4	NO	60	+5	NO	
R244 (single-family residence) (1)	В	67	54	58	+4	NO	59	+5	NO	

December 1 to December 1	NAO	NAG	Existing	Alt	ternative A		Alternative C			
Representative Receiver (description)(represents)	NAC Category	NAC Level	2013	Predicted 2040	Change (+/-)	Noise Impact	Predicted 2040	Change (+/-)	Noise Impact	
R245 (single-family residence) (1)	В	67	59	64	+5	NO	65	+6	NO	
R246 (single-family residence) (1)	В	67	60	65	+5	NO	65	+5	NO	
R247 (single-family residence) (1)	В	67	59	63	+4	NO	64	+5	NO	
R248 (single-family residence) (1)	В	67	59	63	+4	NO	63	+4	NO	
R249 (single-family residence) (1)	В	67	59	63	+4	NO	63	+4	NO	
R250 (single-family residence) (1)	В	67	59	63	+4	NO	63	+4	NO	
R251 (single-family residence) (1)	В	67	56	59	+3	NO	59	+3	NO	
R252 (single-family residence) (1)	В	67	55	58	+3	NO	58	+3	NO	
R253 (single-family residence) (1)	В	67	56	58	+2	NO	58	+2	NO	
R254 (church) (1)	D	52	40	45	+5	NO	45	+5	NO	
R255 (church) (1)	С	67	56	58	+2	NO	58	+2	NO	
R256-1 (apartment floor 1) (56)	В	67	60	63	+3	NO	62	+2	NO	
R256-2 (apartment floor 2) (56)	В	67	63	70	+7	YES	70	+7	YES	
R256-3 (apartment floor 3) (56)	В	67	65	73	+8	YES	73	+8	YES	
R257 (assisted-living facility) (1)	С	67	59	62	+3	NO	62	+3	NO	
R258 (single-family residence) (1)	В	67	60	58	-2	NO	58	-2	NO	
R259 (single-family residence) (1)	В	67	61	57	-4	NO	57	-4	NO	
R260 (church) (1)	D	52	37	35	-2	NO	35	-2	NO	

Burney at the Booking	NAC		F. J. W.	Alt	ternative A		Alt	ernative C	
Representative Receiver (description)(represents)	NAC Category	NAC Level	Existing 2013	Predicted 2040	Change (+/-)	Noise Impact	Predicted 2040	Change (+/-)	Noise Impact
R261 (single-family residence) (1)	В	67	66	61	-5	NO	61	-5	NO
R262 (single-family residence) (1)	В	67	67	61	-6	NO	61	-6	NO
R263 (single-family residence) (1)	В	67	66	60	-6	NO	60	-6	NO
R264 (single-family residence) (1)	В	67	67	61	-6	NO	61	-6	NO
R265 (single-family residence) (1)	В	67	56	53	-3	NO	53	-3	NO
R266 (single-family residence) (1)	В	67	57	53	-4	NO	53	-4	NO
R267-1 (apartment floor 1) (54)	В	67	65	63	-2	NO	63	-2	NO
R267-2 (apartment floor 2) (54)	В	67	67	69	+2	YES	69	+2	YES
R267-3 (apartment floor 3) (54)	В	67	68	73	+5	YES	73	+5	YES
R268 (single-family residence) (1)	В	67	57	55	-2	NO	55	-2	NO
R269 (single-family residence) (1)	В	67	63	59	-4	NO	59	-4	NO
R270 (single-family residence) (1)	В	67	58	57	-1	NO	57	-1	NO
R271 (single-family residence) (1)	В	67	56	55	-1	NO	55	-1	NO
R272 (single-family residence) (1)	В	67	54	52	-2	NO	51	-3	NO
R273 (single-family residence) (1)	В	67	54	52	-2	NO	52	-2	NO
R274 (single-family residence) (1)	В	67	66	60	-6	NO	60	-6	NO
R275 (single-family residence) (1)	В	67	66	60	-6	NO	60	-6	NO
R276 (single-family residence) (1)	В	67	59	56	-3	NO	56	-3	NO

	NAC	AC NAC		Alt	ternative A		Alternative C			
Representative Receiver (description)(represents)	NAC Category	Level	Existing 2013	Predicted 2040	Change (+/-)	Noise Impact	Predicted 2040	Change (+/-)	Noise Impact	
R277 (single-family residence) (1)	В	67	56	54	-2	NO	54	-2	NO	
R278 (single-family residence) (1)	В	67	57	55	-2	NO	54	-3	NO	
R279 (single-family residence) (1)	В	67	58	55	-3	NO	54	-4	NO	
R280 (single-family residence) (1)	В	67	59	56	-3	NO	55	-4	NO	
R281 (single-family residence) (1)	В	67	61	57	-4	NO	56	-5	NO	
R282 (single-family residence) (1)	В	67	62	58	-4	NO	58	-4	NO	
R283 (single-family residence) (1)	В	67	63	60	-3	NO	59	-4	NO	
R284 (single-family residence) (1)	В	67	62	61	-1	NO	60	-2	NO	
R285 (single-family residence) (1)	В	67	61	60	-1	NO	59	-2	NO	
R286 (single-family residence) (1)	В	67	59	56	-3	NO	55	-4	NO	
R287 (single-family residence) (1)	В	67	59	56	-3	NO	55	-4	NO	
R288 (single-family residence) (1)	В	67	58	55	-3	NO	54	-4	NO	
R289 (single-family residence) (1)	В	67	57	55	-2	NO	54	-3	NO	
R290 (single-family residence) (1)	В	67	57	55	-2	NO	53	-4	NO	
R291 (single-family residence) (1)	В	67	57	55	-2	NO	54	-3	NO	
R292 (single-family residence) (1)	В	67	58	56	-2	NO	55	-3	NO	
R293 (single-family residence) (1)	В	67	59	58	-1	NO	57	-2	NO	
R294 (single-family residence) (1)	В	67	58	57	-1	NO	56	-2	NO	

Barres and the Barrelone	NAC		Edulos	Alt	ternative A		Alternative C			
Representative Receiver (description)(represents)	NAC Category	NAC Level	Existing 2013	Predicted 2040	Change (+/-)	Noise Impact	Predicted 2040	Change (+/-)	Noise Impact	
R295 (single-family residence) (1)	В	67	61	62	+1	NO	66	+5	YES	
R296 (single-family residence) (1)	В	67	61	62	+1	NO	66	+5	YES	
R297 (single-family residence) (1)	В	67	60	61	+1	NO	65	+5	NO	
R298 (single-family residence) (1)	В	67	59	60	+1	NO	64	+5	NO	
R299 (single-family residence) (1)	В	67	63	66	+3	YES	69	+6	YES	
R300 (single-family residence) (1)	В	67	61	63	+2	NO	66	+5	YES	
R301 (single-family residence) (1)	В	67	56	56	0	NO	60	+4	NO	
R302 (single-family residence) (1)	В	67	55	58	+3	NO	61	+6	NO	
R303 (single-family residence) (1)	В	67	56	61	+5	NO	66	+10	YES	
R304 (single-family residence) (1)	В	67	64	68	+4	YES	69	+5	YES	
R305 (single-family residence) (1)	В	67	65	69	+4	YES	69	+4	YES	
R306 (single-family residence) (1)	В	67	66	70	+4	YES	69	+3	YES	
R307 (single-family residence) (1)	В	67	63	69	+6	YES	68	+5	YES	
R308 (single-family residence) (1)	В	67	65	70	+5	YES	69	+4	YES	
R309 (single-family residence) (1)	В	67	65	70	+5	YES	69	+4	YES	
R310 (single-family residence) (1)	В	67	67	72	+5	YES	70	+3	YES	
R311 (single-family residence) (1)	В	67	66	72	+6	YES	70	+4	YES	
R312 (single-family residence) (1)	В	67	65	72	+7	YES	69	+4	YES	

Daniel and the Breedow	N110	NAC	Finter	Alt	ternative A		Alternative C			
Representative Receiver (description)(represents)	NAC Category	NAC Level	Existing 2013	Predicted 2040	Change (+/-)	Noise Impact	Predicted 2040	Change (+/-)	Noise Impact	
R313 (single-family residence) (1)	В	67	64	70	+6	YES	69	+5	YES	
R314 (single-family residence) (1)	В	67	64	69	+5	YES	66	+2	YES	
R315 (single-family residence) (1)	В	67	61	65	+4	NO	63	+2	NO	
R316 (single-family residence) (1)	В	67	54	56	+2	NO	59	+5	NO	
R317 (single-family residence) (1)	В	67	54	57	+3	NO	59	+5	NO	
R318 (single-family residence) (1)	В	67	54	57	+3	NO	59	+5	NO	
R319 (single-family residence) (1)	В	67	55	58	+3	NO	60	+5	NO	
R320 (single-family residence) (1)	В	67	55	59	+4	NO	61	+6	NO	
R321 (single-family residence) (1)	В	67	57	61	+4	NO	62	+5	NO	
R322 (single-family residence) (1)	В	67	58	62	+4	NO	63	+5	NO	
R323 (single-family residence) (1)	В	67	58	63	+5	NO	63	+5	NO	
R324 (single-family residence) (1)	В	67	57	60	+3	NO	60	+3	NO	
R325 (single-family residence) (1)	В	67	55	58	+3	NO	59	+4	NO	
R326 (single-family residence) (1)	В	67	62	66	+4	YES	64	+2	NO	
R327 (single-family residence) (1)	В	67	62	66	+4	YES	64	+2	NO	
R328 (single-family residence) (1)	В	67	62	66	+4	YES	64	+2	NO	
R329 (single-family residence) (1)	В	67	63	66	+3	YES	64	+1	NO	
R330 (single-family residence) (1)	В	67	64	67	+3	YES	65	+1	NO	

Daniel de Bratina	NAO	NAG	Finter	Alt	ternative A		Alternative C			
Representative Receiver (description)(represents)	NAC Category	NAC Level	Existing 2013	Predicted 2040	Change (+/-)	Noise Impact	Predicted 2040	Change (+/-)	Noise Impact	
R331 (single-family residence) (1)	В	67	65	67	+2	YES	66	+1	YES	
R332 (single-family residence) (1)	В	67	67	69	+2	YES	68	+1	YES	
R333 (single-family residence) (1)	В	67	69	71	+2	YES	70	+1	YES	
R334 (single-family residence) (1)	В	67	60	63	+3	NO	62	+2	NO	
R335 (single-family residence) (1)	В	67	61	64	+3	NO	63	+2	NO	
R336 (single-family residence) (1)	В	67	63	65	+2	NO	65	+2	NO	
R337 (single-family residence) (1)	В	67	66	68	+2	YES	68	+2	YES	
R338 (single-family residence) (1)	В	67	63	65	+2	NO	65	+2	NO	
R339 (single-family residence) (1)	В	67	60	63	+3	NO	62	+2	NO	
R340 (single-family residence) (1)	В	67	59	62	+3	NO	61	+2	NO	
R341 (single-family residence) (1)	В	67	58	61	+3	NO	60	+2	NO	
R342 (single-family residence) (1)	В	67	57	60	+3	NO	59	+2	NO	
R343 (single-family residence) (1)	В	67	59	62	+3	NO	61	+2	NO	
R344 (single-family residence) (1)	В	67	59	61	+2	NO	61	+2	NO	
R345 (single-family residence) (1)	В	67	56	59	+3	NO	58	+2	NO	
R346 (funeral home) (1)	D	52	46	49	+3	NO	48	+2	NO	
R347 (cemetery) (1)	С	67	58	63	+5	NO	62	+4	NO	
R348 (cemetery) (1)	С	67	60	66	+6	YES	65	+5	NO	

Daniel de Branker		NAC y Level	Existing 2013	Alternative A			Alternative C		
Representative Receiver (description)(represents)	NAC Category			Predicted 2040	Change (+/-)	Noise Impact	Predicted 2040	Change (+/-)	Noise Impact
R349 (cemetery) (1)	С	67	59	66	+7	YES	66	+7	YES
R350 (hotel) (1)	E	72	60	68	+8	NO	68	+8	NO
R351 (apartment floor 1) (4)	В	67	57	61	+4	NO	61	+4	NO
R352 (park) (1)	С	67	68	70	+2	YES	71	+3	YES
R353 (church) (1)	С	67	69	71	+2	YES	72	+3	YES
R354 (single-family residence) (1)	В	67	60	63	+3	NO	64	+4	NO
R355 (single-family residence) (1)	В	67	61	64	+3	NO	65	+4	NO
R356 (single-family residence) (1)	В	67	61	64	+3	NO	64	+3	NO
R357 (single-family residence) (1)	В	67	61	64	+3	NO	64	+3	NO
R358 (single-family residence) (1)	В	67	60	63	+3	NO	63	+3	NO
R359 (single-family residence) (1)	В	67	60	63	+3	NO	63	+3	NO
R360 (single-family residence) (1)	В	67	69	71	+2	YES	72	+3	YES
R361 (single-family residence) (1)	В	67	72	72	0	YES	73	+1	YES
R362 (single-family residence) (1)	В	67	70	71	+1	YES	72	+2	YES
R363 (single-family residence) (1)	В	67	69	71	+2	YES	71	+2	YES
R364 (single-family residence) (1)	В	67	68	70	+2	YES	70	+2	YES
R365 (single-family residence) (1)	В	67	67	69	+2	YES	70	+3	YES
R366 (single-family residence) (1)	В	67	67	69	+2	YES	69	+2	YES

Barran adultus Barrian	NAC	NAC Level	Existing 2013	Alternative A			Alternative C			
Representative Receiver (description)(represents)	NAC Category			Predicted 2040	Change (+/-)	Noise Impact	Predicted 2040	Change (+/-)	Noise Impact	
R367 (single-family residence) (1)	В	67	66	69	+3	YES	69	+3	YES	
R368 (single-family residence) (1)	В	67	65	68	+3	YES	68	+3	YES	
R369 (single-family residence) (1)	В	67	64	67	+3	YES	68	+4	YES	
R370 (single-family residence) (1)	В	67	63	66	+3	YES	66	+3	YES	
R371 (single-family residence) (1)	В	67	62	65	+3	NO	65	+3	NO	
R372 (single-family residence) (1)	В	67	63	67	+4	YES	67	+4	YES	
R373 (single-family residence) (1)	В	67	64	67	+3	YES	68	+4	YES	
R374 (single-family residence) (1)	В	67	63	66	+3	YES	66	+3	YES	
R375 (single-family residence) (1)	В	67	63	67	+4	YES	67	+4	YES	
R376 (single-family residence) (1)	В	67	62	65	+3	NO	66	+4	YES	
R377 (single-family residence) (1)	В	67	61	64	+3	NO	65	+4	NO	
R378 (single-family residence) (1)	В	67	61	64	+3	NO	64	+3	NO	
R379 (single-family residence) (1)	В	67	60	63	+3	NO	63	+3	NO	
R380 (single-family residence) (1)	В	67	60	63	+3	NO	63	+3	NO	
R381 (single-family residence) (1)	В	67	63	66	+3	YES	67	+4	YES	
R382 (single-family residence) (1)	В	67	62	66	+4	YES	66	+4	YES	
R383 (single-family residence) (1)	В	67	61	65	+4	NO	65	+4	NO	
R384 (single-family residence) (1)	В	67	61	65	+4	NO	65	+4	NO	

Donoscontativo Doceivos	NAC Category	NAC Level	Existing 2013	Alternative A			Alternative C		
Representative Receiver (description)(represents)				Predicted 2040	Change (+/-)	Noise Impact	Predicted 2040	Change (+/-)	Noise Impact
R385 (single-family residence) (1)	В	67	62	66	+4	YES	67	+5	YES
R386 (single-family residence) (1)	В	67	61	66	+5	YES	66	+5	YES
R387 (single-family residence) (1)	В	67	61	66	+5	YES	66	+5	YES
R388 (single-family residence) (1)	В	67	61	65	+4	NO	66	+5	YES
R389 (single-family residence) (1)	В	67	61	66	+5	YES	66	+5	YES
R390 (single-family residence) (1)	В	67	60	65	+5	NO	65	+5	NO
R391 (single-family residence) (1)	В	67	60	65	+5	NO	65	+5	NO
R392 (single-family residence) (1)	В	67	60	64	+4	NO	64	+4	NO
R393 (single-family residence) (1)	В	67	60	65	+5	NO	65	+5	NO
R394 (single-family residence) (1)	В	67	60	64	+4	NO	64	+4	NO
R395 (single-family residence) (1)	В	67	60	65	+5	NO	65	+5	NO
R396 (single-family residence) (1)	В	67	60	64	+4	NO	65	+5	NO
R397 (single-family residence) (1)	В	67	59	64	+5	NO	64	+5	NO
R398 (single-family residence) (1)	В	67	59	63	+4	NO	64	+5	NO
R399 (single-family residence) (1)	В	67	60	64	+4	NO	64	+4	NO
R400 (single-family residence) (1)	В	67	59	63	+4	NO	64	+5	NO
R401 (single-family residence) (1)	В	67	59	62	+3	NO	63	+4	NO
R402 (single-family residence) (1)	В	67	59	62	+3	NO	63	+4	NO

Barres and the Barrelon	NAC	NAC Level	Existing 2013	Alternative A			Alternative C			
Representative Receiver (description)(represents)	NAC Category			Predicted 2040	Change (+/-)	Noise Impact	Predicted 2040	Change (+/-)	Noise Impact	
R403 (single-family residence) (1)	В	67	63	68	+5	YES	68	+5	YES	
R404 (single-family residence) (1)	В	67	62	66	+4	YES	66	+4	YES	
R405 (single-family residence) (1)	В	67	70	74	+4	YES	74	+4	YES	
R406 (single-family residence) (1)	В	67	69	73	+4	YES	73	+4	YES	
R407 (single-family residence) (1)	В	67	68	72	+4	YES	72	+4	YES	
R408 (single-family residence) (1)	В	67	67	71	+4	YES	71	+4	YES	
R409 (single-family residence) (1)	В	67	66	70	+4	YES	70	+4	YES	
R410 (single-family residence) (1)	В	67	65	69	+4	YES	69	+4	YES	
R411 (single-family residence) (1)	В	67	64	67	+3	YES	67	+3	YES	
R412 (single-family residence) (1)	В	67	62	66	+4	YES	66	+4	YES	
R413 (single-family residence) (1)	В	67	62	65	+3	NO	65	+3	NO	
R414 (single-family residence) (1)	В	67	61	65	+4	NO	65	+4	NO	
R415 (single-family residence) (1)	В	67	61	64	+3	NO	64	+3	NO	
R416 (single-family residence) (1)	В	67	60	63	+3	NO	63	+3	NO	
R417 (single-family residence) (1)	В	67	60	63	+3	NO	63	+3	NO	
R418 (single-family residence) (1)	В	67	71	75	+4	YES	75	+4	YES	
R419 (single-family residence) (1)	В	67	71	75	+4	YES	74	+3	YES	
R420 (single-family residence) (1)	В	67	70	74	+4	YES	73	+3	YES	

Dominocontativo Doceivos	NAC Category	NAC Level	Existing 2013	Alternative A			Alternative C			
Representative Receiver (description)(represents)				Predicted 2040	Change (+/-)	Noise Impact	Predicted 2040	Change (+/-)	Noise Impact	
R421 (single-family residence) (1)	В	67	68	73	+5	YES	72	+4	YES	
R422 (single-family residence) (1)	В	67	66	70	+4	YES	70	+4	YES	
R423 (single-family residence) (1)	В	67	67	71	+4	YES	71	+4	YES	
R424 (single-family residence) (1)	В	67	65	68	+3	YES	68	+3	YES	
R425 (single-family residence) (1)	В	67	72	76	+4	YES	75	+3	YES	
R426 (single-family residence) (1)	В	67	70	74	+4	YES	74	+4	YES	
R427 (single-family residence) (1)	В	67	68	72	+4	YES	72	+4	YES	
R428 (single-family residence) (1)	В	67	65	69	+4	YES	69	+4	YES	
R429 (single-family residence) (1)	В	67	64	67	+3	YES	67	+3	YES	
R430 (single-family residence) (1)	В	67	71	74	+3	YES	74	+3	YES	
R431 (single-family residence) (1)	В	67	68	72	+4	YES	71	+3	YES	
R432 (single-family residence) (1)	В	67	66	70	+4	YES	69	+3	YES	
R433 (single-family residence) (1)	В	67	65	69	+4	YES	68	+3	YES	
R434 (single-family residence) (1)	В	67	64	67	+3	YES	67	+3	YES	
R435 (single-family residence) (1)	В	67	62	66	+4	YES	65	+3	NO	
R436 (single-family residence) (1)	В	67	60	64	+4	NO	64	+4	NO	
R437 (soccer field) (1)	С	67	65	69	+4	YES	69	+4	YES	
R438 (soccer field) (1)	С	67	66	69	+3	YES	69	+3	YES	

	Representative Receiver (description)(represents)		NAC Level	Existing 2013	Alt	ternative A		Alternative C			
					Predicted 2040	Change (+/-)	Noise Impact	Predicted 2040	Change (+/-)	Noise Impact	
	R439 (soccer field) (1)	С	67	62	65	+3	NO	65	+3	NO	
	R440 (soccer field) (1)	С	67	61	64	+3	NO	64	+3	NO	
	R441-1 (apartment floor 1) (22)	В	67	62	63	+1	NO	63	+1	NO	
	R441-2 (apartment floor 2) (22)	В	67	65	67	+2	YES	67	+2	YES	
	R442 (golf range) (1)	С	67	71	73	+2	YES	73	+2	YES	
	R443 (hotel) (1)	Е	72	65	67	+2	NO	67	+2	NO	
	R444 (restaurant) (1)	Е	72	65	62	-3	NO	62	-3	NO	

As indicated in **Table 2**, the proposed project would result in traffic noise impacts and the following noise abatement measures were considered: traffic management, alteration of horizontal and/or vertical alignments, acquisition of undeveloped property to act as a buffer zone and the construction of traffic noise barriers.

Before any abatement measure can be proposed for incorporation into the project, it must be both feasible and reasonable. In order to be "feasible," the abatement measure must be able to reduce the noise level at greater than 50% of impacted, first-row receivers by at least 5 dB(A); and to be "reasonable," it must not exceed the cost-effectiveness criterion of \$25,000 for each receiver that would benefit by a reduction of at least 5 dB(A) and the abatement measure must be able to reduce the noise level of at least one impacted, first-row receiver by at least 7 dB(A).

Traffic management: control devices could be used to reduce the speed of the traffic; however, the minor benefit of one dB(A) per five mph reduction in speed does not outweigh the associated increase in congestion and air pollution. Other measures such as time or use restrictions for certain vehicles are prohibited on state highways.

Alteration of horizontal and/or vertical alignments: any alteration of the existing alignment would displace existing businesses and residences, require additional right-of-way and not be cost effective/reasonable.

Buffer zone: the acquisition of undeveloped property to act as a buffer zone is designed to avoid rather than abate traffic noise impacts and, therefore, is not feasible.

Traffic noise barriers: this is the most commonly used noise abatement measure. Traffic noise barriers were evaluated for each of the impacted receiver locations with the following results:

(a) Alternative A

Traffic noise barriers would not be feasible and reasonable for any of the following impacted receivers and, therefore, are not proposed for incorporation into the project:

R1 (Figure 2, Map 1): this receiver represents a single impacted residence with a driveway facing the roadway. A continuous traffic noise barrier would restrict access to this residence. Gaps in a traffic noise wall would satisfy access requirements but the resulting non-continuous walls segments would not be sufficient to achieve the minimum, feasible reduction of 5 dB(A) or the noise reduction design goal of 7 dB(A).

R2-3, R3, R4 (Figure 2, Map 1); these receivers represent two impacted 3rd floor apartments and two dog parks. A traffic noise barrier placed along the right-of-way

line, up to 20 feet in height, was not sufficient to achieve the minimum, feasible reduction of 5 dB(A) or the noise reduction design goal of 7 dB(A).

R5-R10, R14 (Figure 2, Maps 1 and 2): these receivers represent a total of seven impacted residences. A traffic noise barrier placed along the right-of-way line varying in height from 10 to 20 feet was evaluated in this area attempting to shield these impacted residences. A traffic noise wall that would achieve the minimum feasible reduction of 5 dB(A) while achieving a 7 dB(A) noise reduction design goal at each of these receivers would exceed the reasonable, cost-effectiveness criterion of \$25,000 per benefited receiver.

R19 (Figure 2, Map 2): this receiver represents a single impacted residence. A traffic noise barrier placed along the right-of-way line, up to 20 feet in height, was not sufficient to achieve the minimum, feasible reduction of 5 dB(A) or the noise reduction design goal of 7 dB(A).

R26 (Figure 2, Map 2) and R36 (Figure 2, Map 3): these receivers are separate, individual residences. Traffic noise walls that would achieve the minimum feasible reduction of 5 dB(A) while achieving a 7 dB(A) noise reduction design goal at each of these receivers would exceed the reasonable, cost-effectiveness criterion of \$25,000 per benefited receiver.

R81-and R82 (Figure 2, Map 8): these receivers represent a total of two impacted residences. A traffic noise barrier placed along the right-of-way line, up to 20 feet in height, was not sufficient to achieve the minimum, feasible reduction of 5 dB(A) or the noise reduction design goal of 7 dB(A).

R91 (Figure 2, Map 8): this receiver represents a single impacted residence. A traffic noise barrier placed along the right-of-way line, up to 20 feet in height, was not sufficient to achieve the minimum, feasible reduction of 5 dB(A) or the noise reduction design goal of 7 dB(A).

R95-1, R95-2 and R99 (Figure 2, Map 7): these receivers represent 128 1st and 2nd story receivers at Settler's Creek Apartments and a single impacted residence, of which 10 are first-row impacted receivers. A traffic noise barrier placed along the right-of-way line varying in height from 10 to 20 feet was evaluated in this area attempting to shield these impacted residences. A traffic noise wall that would achieve the minimum feasible reduction of 5 dB(A) while achieving a 7 dB(A) noise reduction design goal exceed the reasonable, cost-effectiveness criterion of \$25,000 per benefited receiver.

R109 and R114 (Figure 2, Map 13): these receivers represent a single impacted residence and the YMCA, both with driveways facing the roadway. A continuous traffic

noise barrier would restrict access to these residences. Gaps in a noise wall would satisfy access requirements but the resulting non-continuous walls segments would not be sufficient to achieve the minimum, feasible reduction of 5 dB(A) or the noise reduction design goal of 7 dB(A).

R135-R136 (Figure 2, Map 1): these receivers represent a total of two impacted residences. A traffic noise barrier placed along the right-of-way line, up to 20 feet in height, was not sufficient to achieve the minimum, feasible reduction of 5 dB(A) or the noise reduction design goal of 7 dB(A).

R213 (Figure 2, Map 3): this receiver is a separate, individual residence. A noise wall that would achieve the minimum feasible reduction of 5 dB(A) while achieving a 7 dB(A) noise reduction design goal would exceed the reasonable, cost-effectiveness criterion of \$25,000 per benefited receiver.

R238 (Figure 2, Map 3 and 4): this receiver represents a single impacted residence. A traffic noise barrier placed along the right-of-way line, up to 20 feet in height, was not sufficient to achieve the minimum, feasible reduction of 5 dB(A) while achieving the 7 dB(A) noise reduction design goal.

R299, R304-R314 (Figure 2, Map 10): these receivers represent a total of 12 impacted residences. These receivers are located on a cliff overlooking US 290 making designing an effective traffic noise barrier difficult. Due to this reason, as well as breaks in the barrier for frontage road access and multiple elevated mainline structures, a traffic noise barrier was unable to be designed that was able to achieve the minimum feasible reduction of 5 dB(A) while achieving the 7 dB(A) noise reduction design goal.

R326-R333, R337 (Figure 2, Map 10 and 12): these receivers represent a total of nine impacted residences. A traffic noise barrier placed along the William Cannon Drive right-of-way line, up to 20 feet in height, was not sufficient to achieve the minimum, feasible reduction of 5 dB(A) or the noise reduction design goal of 7 dB(A).

R348 and R349 (Figure 2, Map 12): these receivers represent two common areas at a cemetery. A traffic noise barrier, up to 20 feet in height placed along the right-of-way line was not sufficient to achieve the minimum feasible reduction of 5 dB(A) while achieving the 7 dB(A) noise reduction design goal.

R352 (Figure 2, Map 13): this receiver represents impacted recreational land use in the area. Due to breaks in the barrier for access, a traffic noise barrier placed along the right-of-way line, up to 20 feet in height, was not sufficient to achieve the minimum feasible reduction of 5 dB(A) while achieving the 7 dB(A) noise reduction design goal.

R353 (Figure 2, Map 13): this receiver represents a single impacted receiver (an outdoor activity area associated with a church). A traffic noise wall that would achieve the minimum feasible reduction of 5 dB(A) while achieving a 7 dB(A) noise reduction design goal at this receiver would exceed the reasonable, cost-effectiveness criterion of \$25,000 per benefited receiver.

R360-R370, R372-R375, R381-R382, R385-R387, R389 (Figure 2, Maps 13): these receivers represent a total of 21 impacted residences. Multiple barrier configurations were evaluated in this area in an attempt to design a feasible and reasonable traffic noise barrier. A traffic noise barrier placed along the right-of-way line, between 10 and 20 feet in height and 477 and 1,681 feet in length that would achieve the minimum feasible reduction of 5 dB(A) while achieving a 7 dB(A) noise reduction design goal for this entire area would exceed the reasonable, cost-effectiveness criterion of \$25,000 per benefited receiver.

R437-R438 (Figure 2, Map 14): these receivers represent impacted recreational land uses in the area. A traffic noise barrier placed along the right-of-way line, up to 20 feet in height, was not sufficient to achieve the minimum feasible reduction of 5 dB(A) while achieving the 7 dB(A) noise reduction design goal.

R441-2 (Figure 2, Map 15): this receiver represents the Monterey Ranch Apartments 2nd story units. A traffic noise barrier placed along the right-of-way line, up to 20 feet in height, was not sufficient to achieve the minimum feasible reduction of 5 dB(A) while achieving the 7 dB(A) noise reduction design goal.

R442 (Figure 2, Map 15): this receiver represents impacted recreational land use in the area. Due to breaks in the barrier for access, a traffic noise barrier placed along the right-of-way line, up to 20 feet in height, was not sufficient to achieve the minimum, feasible reduction of 5 dB(A) or the noise reduction design goal of 7 dB(A).

Traffic noise barriers would be feasible and reasonable for the following impacted receivers and, therefore, are proposed for incorporation into the project:

R146-R162, R166-R168 (Figure 2, Map 2): these receivers represent a total of 20 impacted residences, of which 20 are first-row impacted receivers. Based on preliminary calculations, a traffic noise barrier 1,951 feet in length and 14 feet in height would reduce noise levels by at least 5 dB(A) for 17 first-row impacted receivers and 3 additional benefited receivers at a total cost of \$491,652 or \$24,583 for each benefited receiver. Four first-row impacted receivers are predicted to meet the TxDOT noise reduction design goal of 7 dB(A) or more.

R256-2 and R256-3 (Figure 2, Map 5): Receiver 256 represents 168 first-, second-and third-story receivers at Vineyard Hills Apartments. Twenty-four receivers are impacted in this area, of which 20 are first-row receivers. Based on preliminary calculations, a traffic noise barrier 599 feet in length and 20 feet in height would reduce noise levels by at least 5 dB(A) for 13 first-row impacted receivers and 6 additional benefited receivers at a total cost of \$215,640 or \$11,349 for each benefited receiver. Eleven first-row impacted receivers are predicted to meet the TxDOT noise reduction design goal of 7 dB(A) or more.

R267-2 and R267-3 (Figure 2, Map 6): Receiver 267 represents 162 first-, second-and third-story receivers at Bell Quarry Hill Apartments. Forty-seven receivers are impacted in this area, of which 44 are first-row receivers. Based on preliminary calculations, a traffic noise barrier 842 feet in length and 20 feet in height would reduce noise levels by at least 5 dB(A) for 37 first-row impacted receivers and 10 additional benefited receivers at a total cost of \$303,120 or \$6,449 for each benefited receiver. Twenty-seven (27) first-row impacted receivers are predicted to meet the TxDOT noise reduction design goal of 7 dB(A) or more.

R403-R412, R418-R435 (Figure 2, Map 14): these receivers represent a total of 28 impacted residences, of which five are first-row receivers. Based on preliminary calculations, a traffic noise barrier 667 feet in length and 19 feet in height would reduce noise levels by at least 5 dB(A) for four first-row impacted receivers and 10 additional benefited receivers at a total cost of \$228,114 or \$16,294 for each benefited receiver. Four first-row impacted receivers are predicted to meet the TxDOT noise reduction design goal of 7 dB(A) or more.

Table 3 summarizes the proposed traffic noise barriers for Alternative A.

Table 3. Traffic Noise Barrier Proposal (Preliminary) – Alternative A

Barrier	Representative Receivers	Total # Benefited	Length (feet)	Height (feet)	Total Cost	Cost per Benefited Receiver
A1	R146-R162, R166-R168	20	1,951	14	\$491,652	\$24,583
A2	R256-2, R256-3	19	599	20	\$215,640	\$11,349
АЗ	R267-2, R267-3	47	842	20	\$303,120	\$6,449

A4	R403-R412, R418-R435	14	667	19	\$228,114	\$16,294

Any subsequent project design changes may require a reevaluation of this preliminary traffic noise barrier proposal. The final decision to construct the proposed noise barrier will not be made until completion of the project design, utility evaluation, and polling of adjacent property owners.

(b) Alternative C

Traffic noise barriers would not be feasible and reasonable for any of the following impacted receivers and, therefore, are not proposed for incorporation into the project:

R1 (Figure 3, Map 1): this receiver represents a single impacted residence with a driveway facing the roadway. A continuous traffic noise barrier would restrict access to this residence. Gaps in a traffic noise wall would satisfy access requirements but the resulting non-continuous walls segments would not be sufficient to achieve the minimum, feasible reduction of 5 dB(A) or the noise reduction design goal of 7 dB(A).

R5, R7, R9, R10 (Figure 3, Maps 1): these receivers represent a total of four impacted residences. A traffic noise barrier placed along the right-of-way line varying in height from 10 to 20 feet was evaluated in this area attempting to shield these impacted residences. A noise wall that would achieve the minimum feasible reduction of 5 dB(A) while achieving a 7 dB(A) noise reduction design goal at each of these receivers would exceed the reasonable, cost-effectiveness criterion of \$25,000 per benefited receiver.

R26 (Figure 3, Map 2): this receiver represents a single impacted residence. A traffic noise wall that would achieve the minimum feasible reduction of 5 dB(A) while achieving a 7 dB(A) noise reduction design goal at this receiver would exceed the reasonable, cost-effectiveness criterion of \$25,000 per benefited receiver.

R36 (Figure 3, Map 4): this receiver represents a single impacted residence. A traffic noise wall that would achieve the minimum feasible reduction of 5 dB(A) while achieving a 7 dB(A) noise reduction design goal at this receiver would exceed the reasonable, cost-effectiveness criterion of \$25,000 per benefited receiver.

R81 and R82 (Figure 3, Map 8): these receivers represent a total of two impacted residences. A traffic noise barrier placed along the right-of-way line, up to 20 feet in height, was not sufficient to achieve the minimum, feasible reduction of 5 dB(A) or the noise reduction design goal of 7 dB(A).

R91 (Figure 3, Map 8): this receiver represents a single impacted residence. A traffic noise barrier placed along the right-of-way line, up to 20 feet in height, was not sufficient to achieve the minimum, feasible reduction of 5 dB(A) or the noise reduction design goal of 7 dB(A).

R95-1, R95-2 and R99 (Figure 2, Map 7): these receivers represent 128 1st and 2nd story receivers at Settler's Creek Apartments and a single impacted residence, of which 10 are first-row impacted receivers. A traffic noise barrier placed along the right-ofway line varying in height from 10 to 20 feet was evaluated in this area attempting to shield these impacted residences. A traffic noise wall that would achieve the minimum feasible reduction of 5 dB(A) while achieving a 7 dB(A) noise reduction design goal exceed the reasonable, cost-effectiveness criterion of \$25,000 per benefited receiver.

R104 (Figure 3, Map 7): this receiver represents 77 mobile home sites in the Country Aire Mobile Home Park. There are four impacted sites, all of which are first-row receivers. A traffic noise barrier placed along the right-of-way line, up to 20 feet in height, was not sufficient to achieve the minimum, feasible reduction of 5 dB(A) at greater than 50% of the first-row impacted receivers.

R109 and R114 (Figure 3, Map 13): these receivers represent a single impacted residence and the YMCA, both with driveways facing the roadway. A continuous traffic noise barrier would restrict access to these residences. Gaps in a traffic noise wall would satisfy access requirements but the resulting non-continuous walls segments would not be sufficient to achieve the minimum, feasible reduction of 5 dB(A) or the noise reduction design goal of 7 dB(A).

R126 (Figure 3, Map 14): this receiver represents a single impacted school, with direct driveway access to the service road creating a gap in the traffic noise barrier. A traffic noise barrier placed along the right-of-way line, up to 20 feet in height, was not sufficient to achieve the minimum, feasible reduction of 5 dB(A) or the noise reduction design goal of 7 dB(A).

R135-R136 (Figure 3, Map 1): these receivers represent a total of two impacted residences. A traffic noise barrier placed along the right-of-way line, up to 20 feet in height, was not sufficient to achieve the minimum, feasible reduction of 5 dB(A) or the noise reduction design goal of 7 dB(A).

R212, R213, R225 (Figure 3, Map 3): these receivers represent a total of three impacted residences. A traffic noise barrier placed along the right-of-way line varying in height from 10 to 20 feet was evaluated in this area attempting to shield these impacted residences. A noise wall that would achieve the minimum feasible reduction of 5 dB(A) while achieving a 7 dB(A) noise reduction design goal at each of these

October 2017

receivers would exceed the reasonable, cost-effectiveness criterion of \$25,000 per benefited receiver.

R234 (Figure 3, Map 3): this receiver represents a single impacted residence. A traffic noise barrier placed along the right-of-way line, up to 20 feet in height, was not sufficient to achieve the minimum, feasible reduction of 5 dB(A) while achieving the dB(A) noise reduction design goal.

R238 (Figure 3, Map 3): this receiver is a separate, individual residence. A noise wall that would achieve the minimum feasible reduction of 5 dB(A) while achieving a 7 dB(A) noise reduction design goal would exceed the reasonable, cost-effectiveness criterion of \$25,000 per benefited receiver.

R295, R296, R299, R300, R303-R314 (Figure 3, Map 10): these receivers represent a total of 16 impacted residences. These receivers are located on a cliff overlooking US 290 making designing an effective traffic noise barrier difficult. Due to this reason, as well as breaks in the barrier for frontage road access and multiple elevated mainline structures, a traffic noise barrier was unable to be designed that was able to achieve the minimum feasible reduction of 5 dB(A) while achieving the 7 dB(A) noise reduction design goal.

R331-R333, R337 (Figure 3, Map 10): these receivers represent a total of four impacted residences. A traffic noise barrier placed along the William Cannon Drive right-of-way line, up to 20 feet in height, was not sufficient to achieve the minimum, feasible reduction of 5 dB(A) or the noise reduction design goal of 7 dB(A).

R349 (Figure 3, Map 12): this receiver represents a common area at a cemetery. A traffic noise barrier, up to 20 feet in height placed along the right-of-way line was not sufficient to achieve the minimum feasible reduction of 5 dB(A) while achieving the 7 dB(A) noise reduction design goal.

R352 (Figure 3, Map 13): this receiver represents impacted recreational land use in the area. Due to breaks in the barrier for access, a traffic noise barrier placed along the ROW line, up to 20 feet in height, was unable to be designed that was able to achieve the minimum feasible reduction of 5 dB(A) while achieving the 7 dB(A) noise reduction design goal.

R353 (Figure 3, Map 13): this represents a single impacted receiver (an outdoor activity area associated with a church). A noise wall that would achieve the minimum feasible reduction of 5 dB(A) while achieving a 7 dB(A) noise reduction design goal at this receiver would exceed the reasonable, cost-effectiveness criterion of \$25,000 per benefited receiver.

R360-R370, R372-R376, R381-R382, R385-R389 (Figure 3, Map 13): these receivers represent a total of 23 impacted residences. Multiple barrier configurations were evaluated in this area in an attempt to design a feasible and reasonable traffic noise barrier. A traffic noise barrier placed along the right-of-way line, between 10 and 20 feet in height and 477 and 1,681 feet in length that would achieve the minimum feasible reduction of 5 dB(A) while achieving a 7 dB(A) noise reduction design goal for this entire area would exceed the reasonable, cost-effectiveness criterion of \$25,000 per benefited receiver.

R437-R438 (Figure 3, Map 14): these receivers represent impacted recreational land uses in the area. A traffic noise barrier placed along the right-of-way line, up to 20 feet in height, was not sufficient to achieve the minimum feasible reduction of 5 dB(A) while achieving the 7 dB(A) noise reduction design goal.

R441-2 (Figure 3, Map 15): this receiver represents the Monterey Ranch Apartments second-story units. A traffic noise barrier placed along the right-of-way line, up to 20 feet in height, was not sufficient to achieve the minimum feasible reduction of 5 dB(A) while achieving the 7 dB(A) noise reduction design goal.

R442 (Figure 3, Map 15): this receiver represents impacted recreational land use in the area. Due to breaks in the barrier for access, a traffic noise barrier placed along the right-of-way line, up to 20 feet in height, was not sufficient to achieve the minimum, feasible reduction of 5 dB(A) or the noise reduction design goal of 7 dB(A).

Traffic noise barriers would be feasible and reasonable for the following impacted receivers and, therefore, are proposed for incorporation into the project:

R153-R156, R160, R166-R168 (Figure 3, Map 2): these receivers represent a total of eight impacted residences, of which all eight are first-row receivers. Based on preliminary calculations, a traffic noise barrier 1,951 feet in length and 15 feet in height would reduce noise levels by at least 5 dB(A) for the eight first-row impacted receivers and an additional 14 benefited receivers at a total cost of \$526,770 or \$23,944 for each benefited receiver. Five first-row impacted receivers are predicted to meet the TxDOT noise reduction design goal of 7 dB(A) or more.

R256-2 and R256-3 (Figure 3, Map 5): Receiver 256 represents 168 first-, secondand third-story receivers at Vineyard Hills Apartments. Twenty-four receivers are impacted in this area, of which 20 are first-row receivers. Based on preliminary calculations, a traffic noise barrier 599 feet in length and 20 feet in height would reduce noise levels by at least 5 dB(A) for 13 first-row impacted receivers and 6 additional benefited receivers at a total cost of \$215,640 or \$11,349 for each benefited receiver. Eleven first-row impacted receivers are predicted to meet the TxDOT noise reduction design goal of 7 dB(A) or more.

R267-2 and R267-3 (Figure 3, Map 6): Receiver 267 represents 162 first-, second-, and third-story receivers at Bell Quarry Hill Apartments. Forty-seven receivers are impacted in this area, of which 43 are first-row receivers. Based on preliminary calculations, a traffic noise barrier 842 feet in length and 20 feet in height would reduce noise levels by at least 5 dB(A) for 36 first-row impacted receivers and 10 additional benefited receivers at a total cost of \$303,120 or \$6,590 for each benefited receiver. Twenty-seven (27) first-row impacted receivers are predicted to meet the TxDOT noise reduction design goal of 7 dB(A) or more.

R403-R412, R418-R434 (Figure 3, Map 14): these receivers represent a total of 27 impacted residences, of which five are first-row receivers. Based on preliminary calculations, a traffic noise barrier 667 feet in length and 17 feet in height would reduce noise levels by at least 5 dB(A) for four first-row impacted receivers and 10 additional benefited receivers at a total cost of \$204,102 or \$14,579 for each benefited receiver. Four first-row impacted receivers are predicted to meet the TxDOT noise reduction design goal of 7 dB(A) or more.

Table 4 summarizes the proposed traffic noise barriers for Alternative C.

Table 4. Traffic Noise Barrier Proposal (Preliminary) – Alternative C

Barrier	Representative	Total #	Length	Height	Total Cost	\$/Benefited
	Receivers	Benefited				Receiver
C1	R153-R156, R160, R166- R168	22	1,951	15	\$526,770	\$23,944
C2	R256-2, R256-3	19	599	20	\$215,640	\$11,349
C3	R267-2, R267-3	46	842	20	\$303,120	\$6,590
C4	R403-R412, R418-R434	14	667	17	\$204,102	\$14,579

Any subsequent project design changes may require a reevaluation of this preliminary traffic noise barrier proposal. The final decision to construct the proposed traffic noise

barrier will not be made until completion of the project design, utility evaluation, and polling of adjacent property owners.

To avoid noise impacts that may result from future development of properties adjacent to the project, local officials responsible for land use control programs must ensure, to the maximum extent possible, no new activities are planned or constructed along or within the following predicted (2040) noise impact contours, as shown on **Table 5**. Due to the extreme geometry, changes in alignment, and changes in speed limit located throughout the project area, these distances are very approximate.

Table 5. Worst-Case Impact Contour Distances for Alternatives A & C

Land Use	Impact Contour	Distance from Right of Way
NAC category B & C	66 dB(A)	≈ 495 feet
NAC category E	71 dB(A)	≈ 335 feet

Noise associated with the construction of the project is difficult to predict. Heavy machinery, the major source of noise in construction, is constantly moving in unpredictable patterns. However, construction normally occurs during daylight hours when occasional loud noises are more tolerable. None of the receivers is expected to be exposed to construction noise for a long duration; therefore, any extended disruption of normal activities is not expected. Provisions will be included in the plans and specifications that require the contractor to make every reasonable effort to minimize construction noise through abatement measures such as work-hour controls and proper maintenance of muffler systems.

A copy of this traffic noise analysis will be available to local officials. On the date of approval of this document (Date of Public Knowledge), FHWA and TxDOT are no longer responsible for providing noise abatement for new development adjacent to the project.

Acronyms and Abbreviations

dB **Decibels** A-weighting dB(A)

FHWA Federal Highway Administration Leq Average or equivalent sound level

Central Texas Regional Mobility Authority **Mobility Authority**

State Loop 1 Mopac

NAC Noise Abatement Criteria RMRanch-to-Market Road

SH State Highway SL State Loop

Texas Department of Transportation **TxDOT**

US U.S. Highway

Oak Hill Parkway October 2017 43

Appendix A Figures

Oak Hill Parkway CSJs: 0113-08-060 & 0700-03-077 October 2017 44

Map 1 of 16

Study Area

Receiver

Sources: Esri, HERE, DeLorme, USGS, Intermap,

Map 2 of 16

DeLorme, USGS, Intermap,

Study Area

Map 3 of 16

Study Area

Receiver

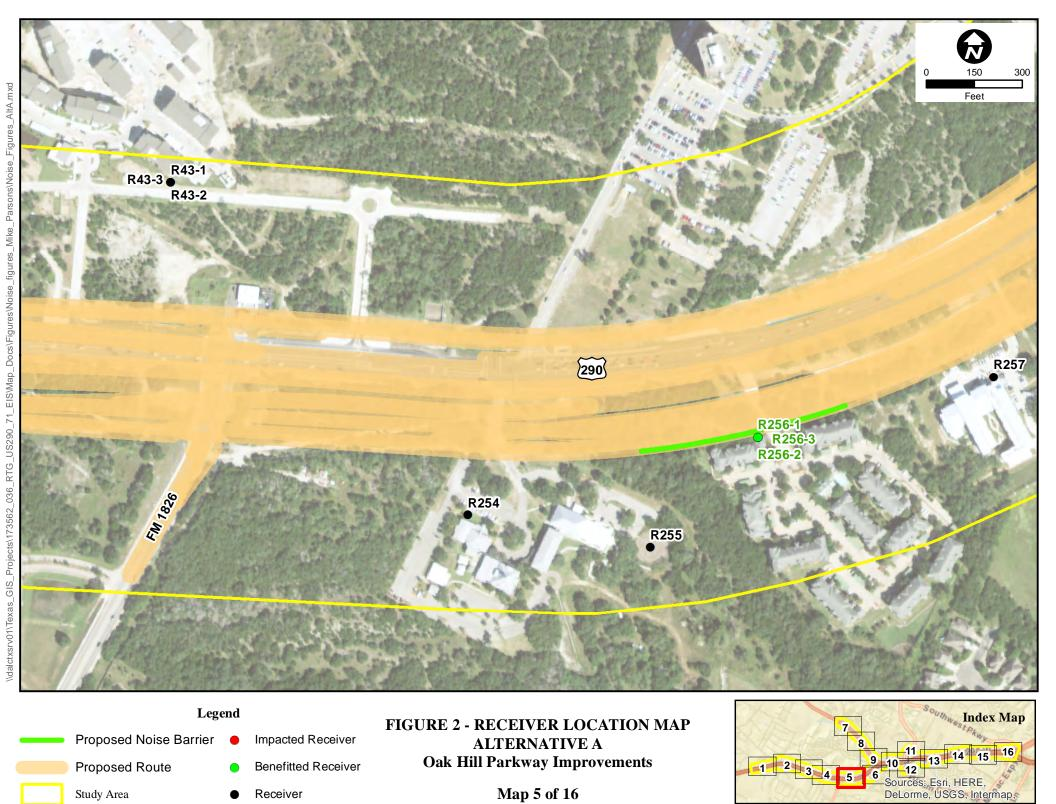
DeLorme, USGS, Intermap,

Map 4 of 16

Receiver

Study Area

DeLorme, USGS, Intermap,



Oak Hill Parkway Improvements

Map 6 of 16

DeLorme, USGS, Intermap,

Proposed Route

Study Area

Benefitted Receiver

Map 8 of 16

Study Area

Receiver

Sources: Esri, HERE, DeLorme, USGS, Intermap,

Oak Hill Parkway Improvements

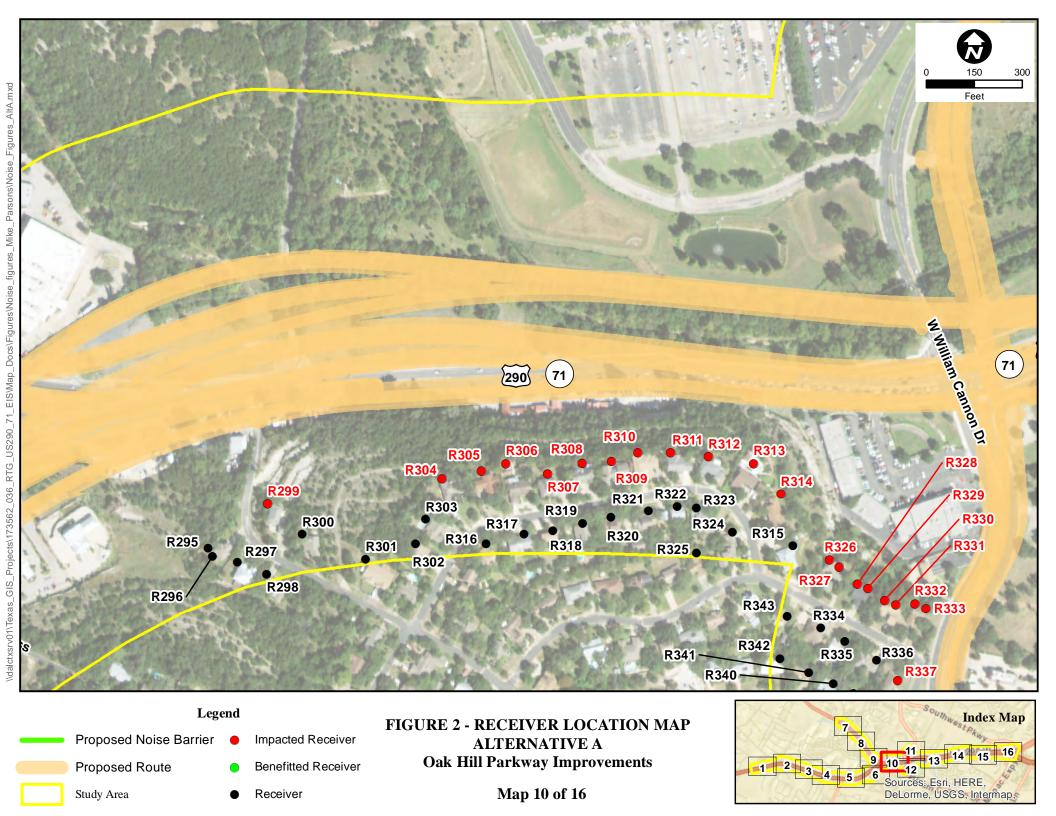
Map 9 of 16

-Sources: Esri, HERE, DeLorme, USGS, Intermap,

Proposed Route

Study Area

Benefitted Receiver



\\dalctxsrv01\Texas_GIS_Projects\173562_036_RTG_US290_71_EIS\\Map_Docs\Figures\Noise_figures_Mike_Parsons\Noise_Figures.

Proposed Noise Barrier Impacted Receiver

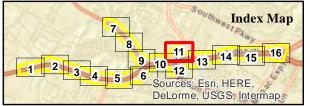
Study Area

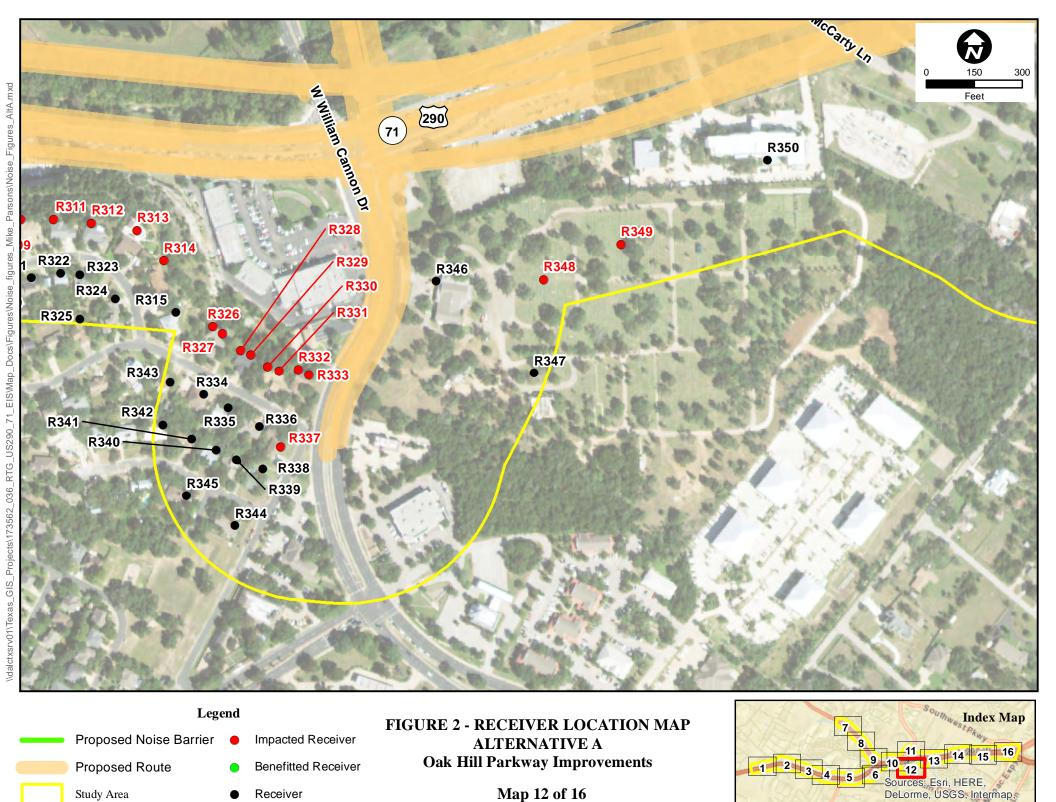
Proposed Route Benefitted Receiver

Receiver

Map 11 of 16

Oak Hill Parkway Improvements





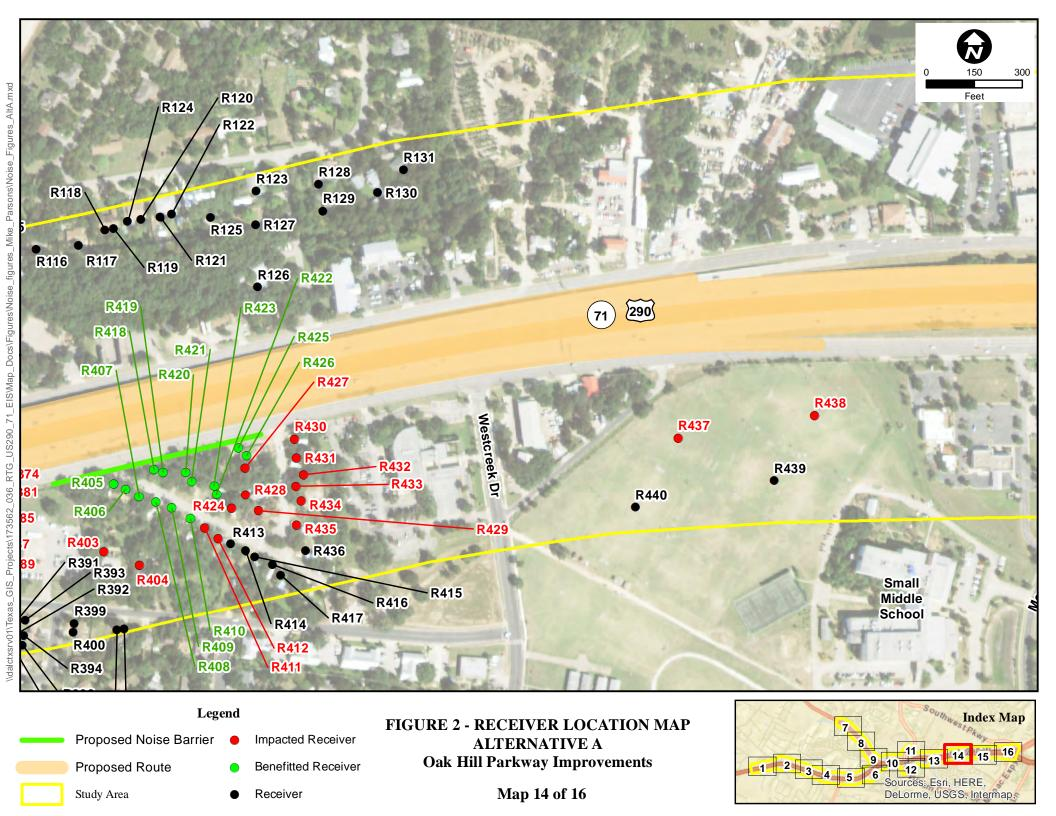
Map 13 of 16

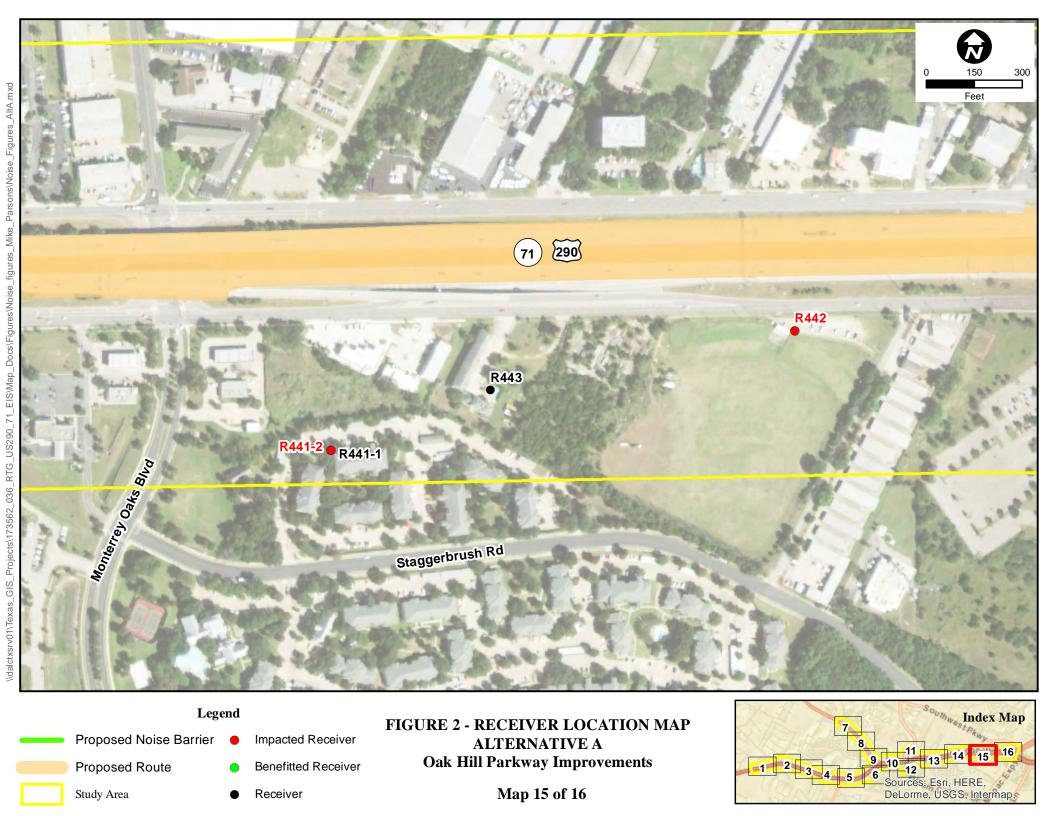
DeLorme, USGS, Intermap,

Proposed Route

Study Area

Benefitted Receiver





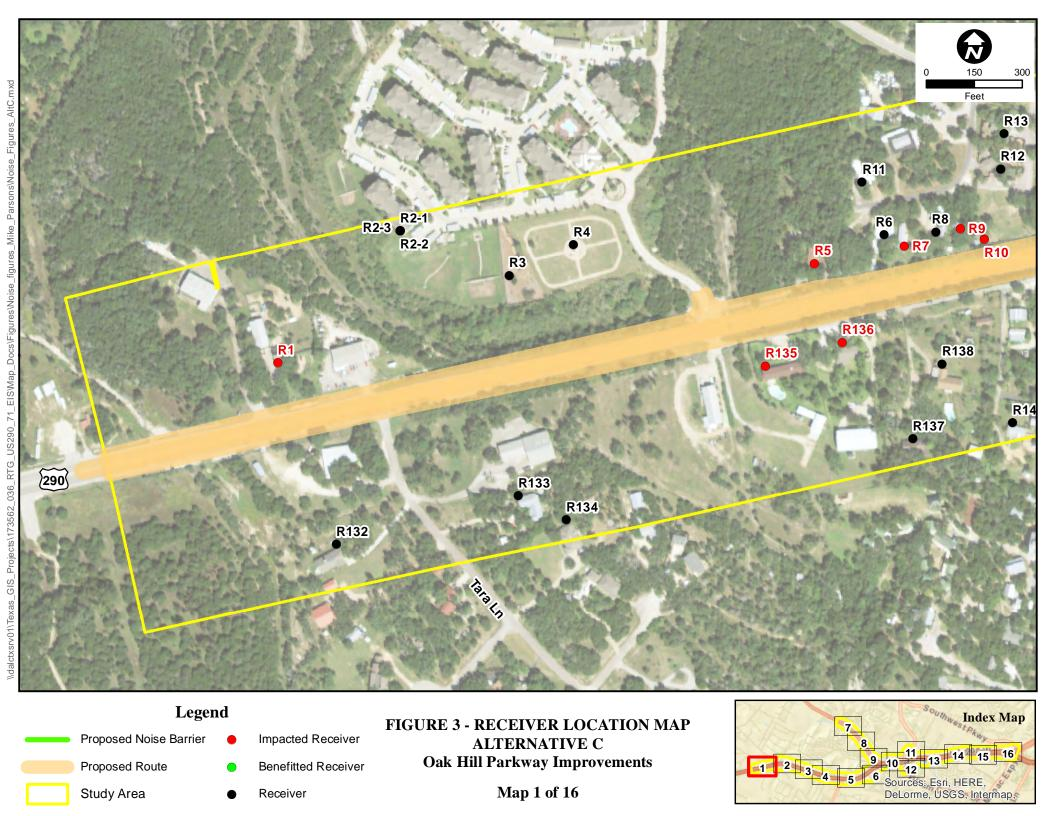
Oak Hill Parkway Improvements

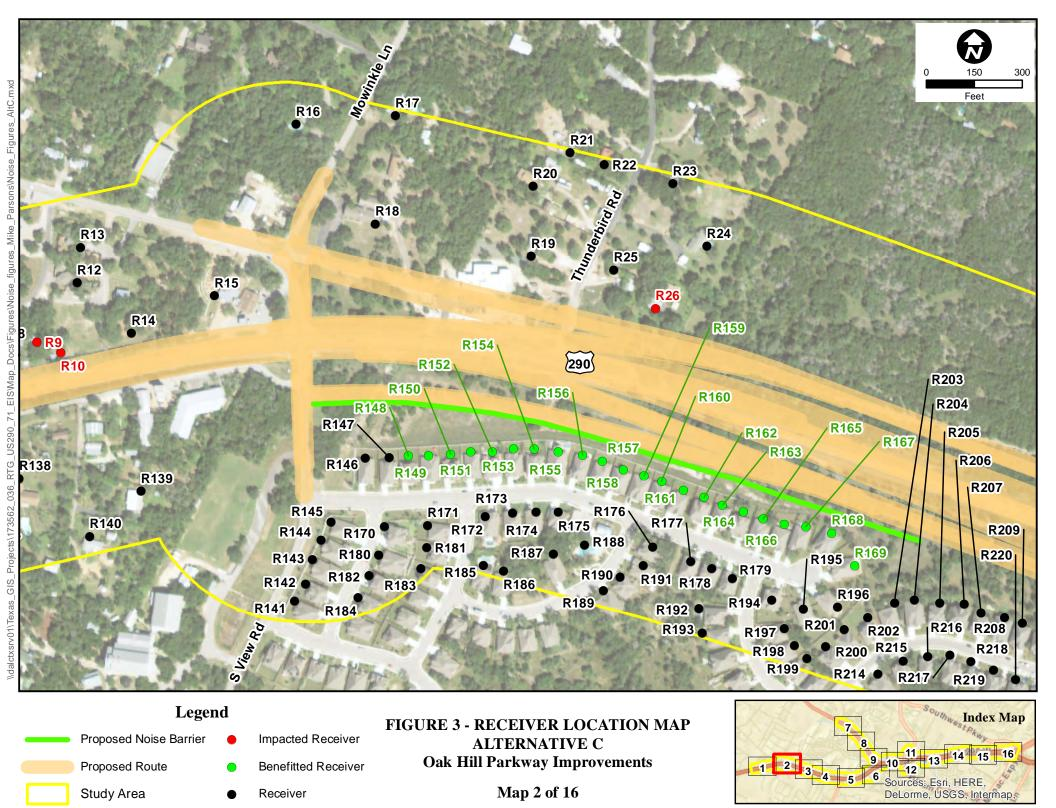
Map 16 of 16

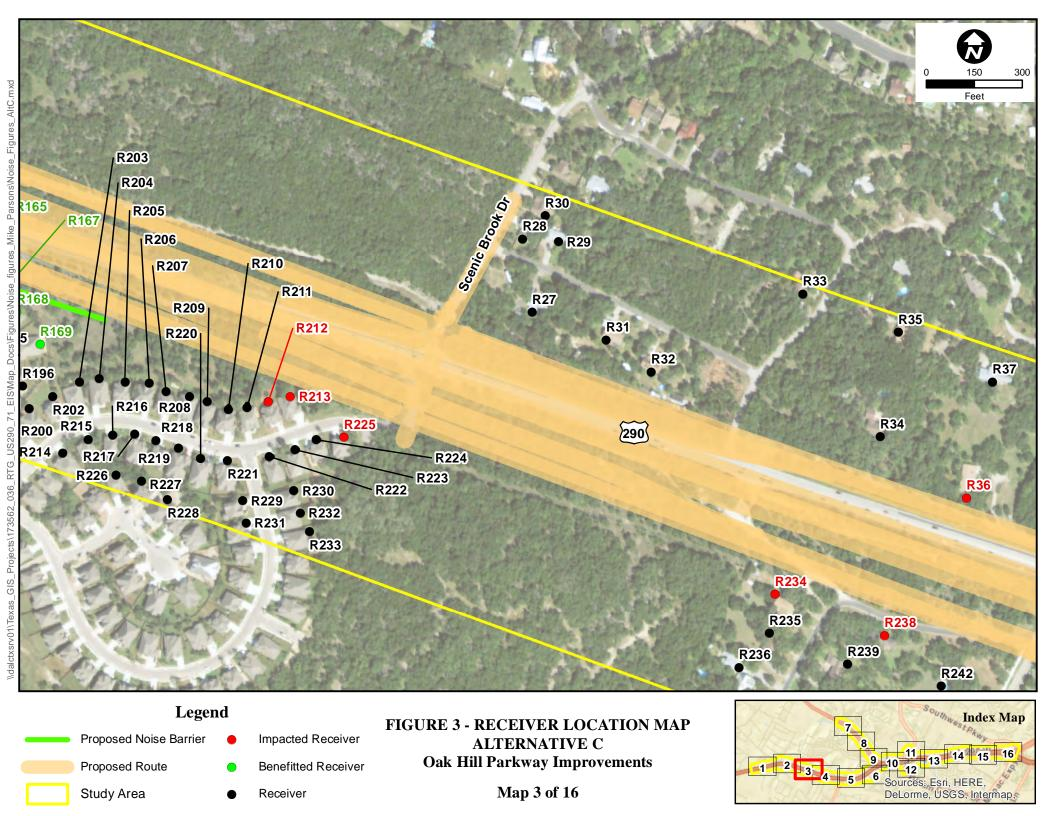
Proposed Route

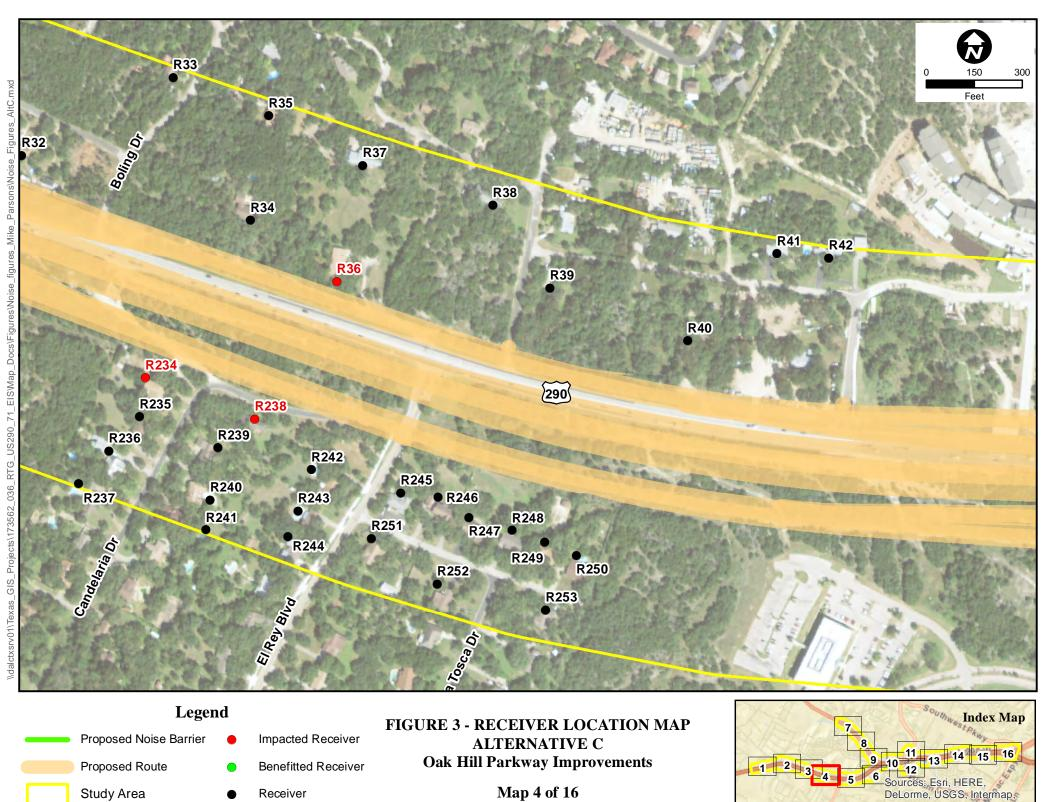
Study Area

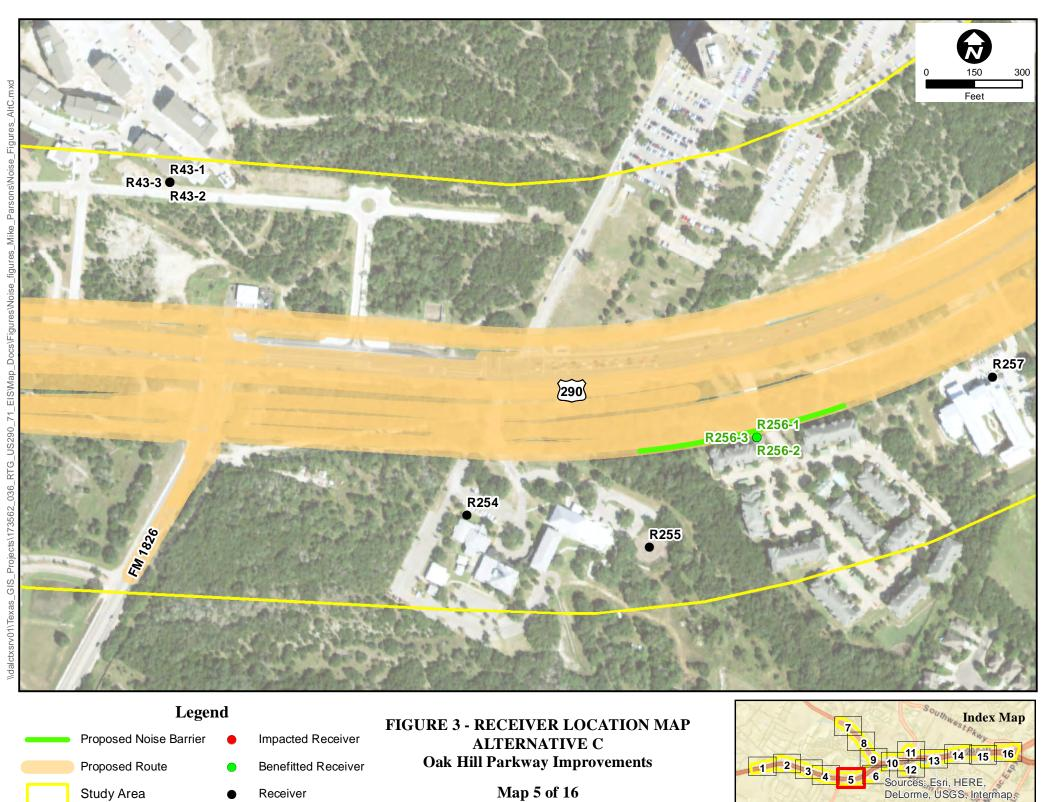
Benefitted Receiver



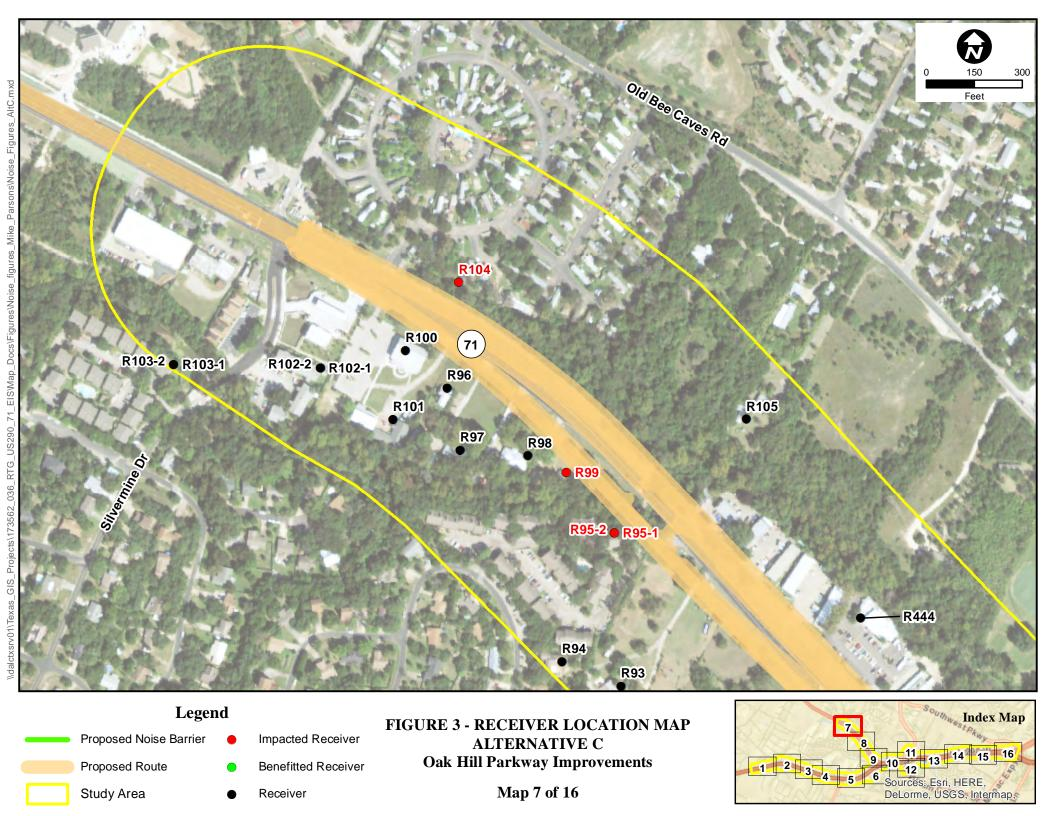


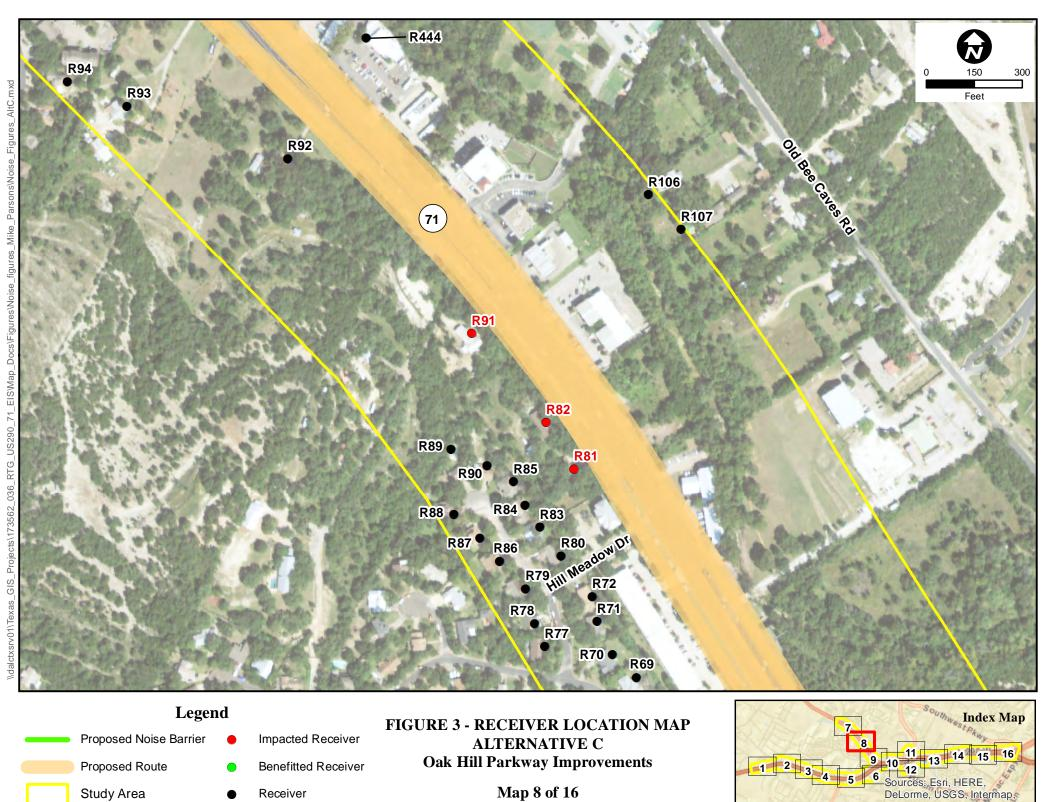






ALTERNATIVE C Oak Hill Parkway Improvements Proposed Route Benefitted Receiver Sources: Esri, HERE, DeLorme, USGS, Intermap, Map 6 of 16 Study Area Receiver

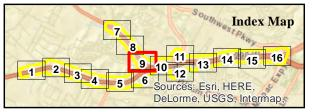


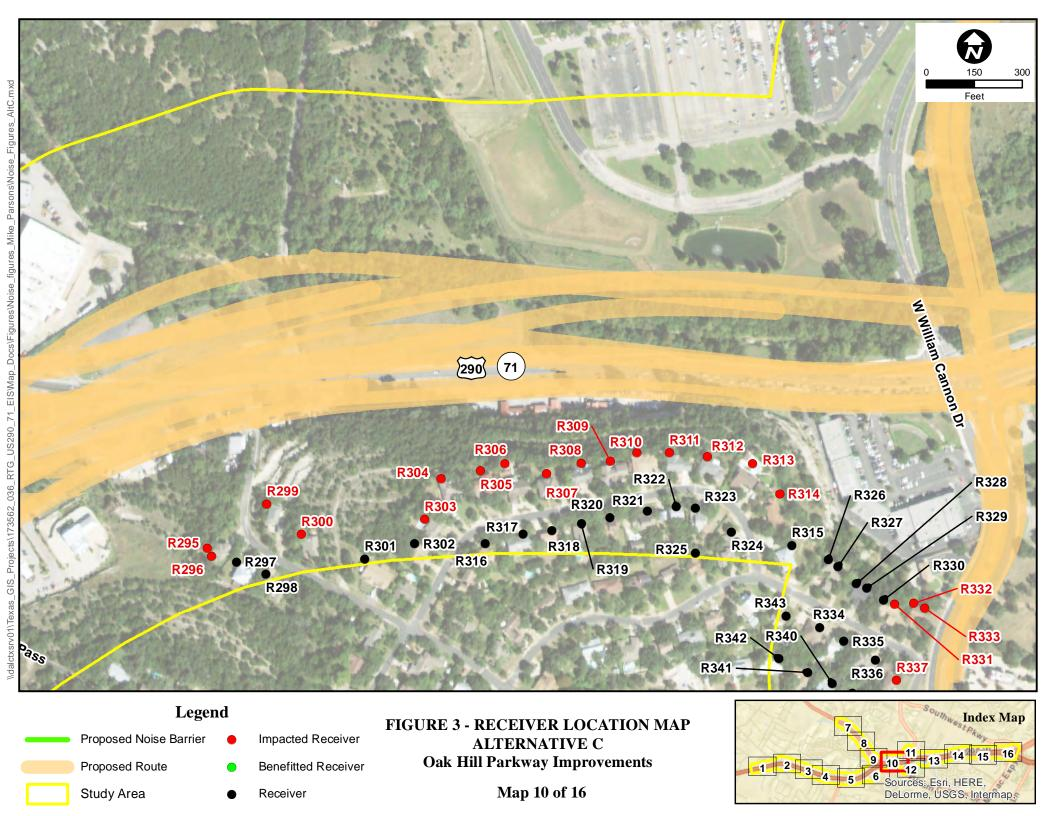


Proposed Route Study Area

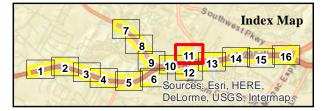
ALTERNATIVE C Oak Hill Parkway Improvements Map 9 of 16

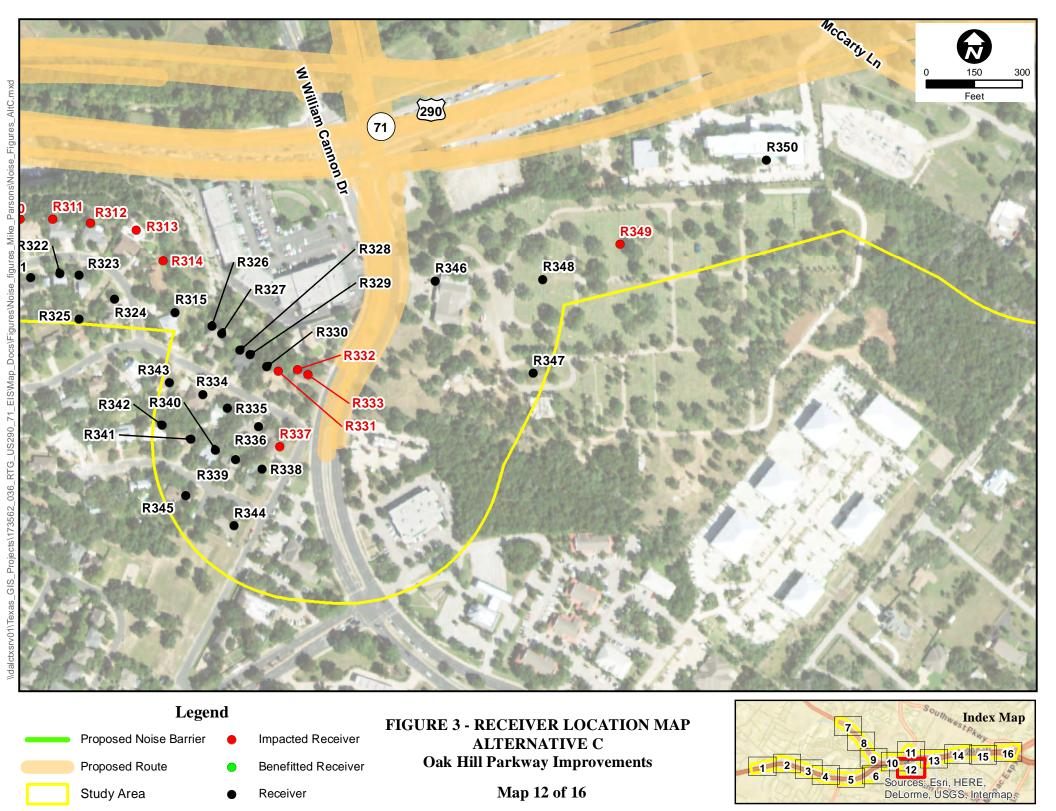
Benefitted Receiver

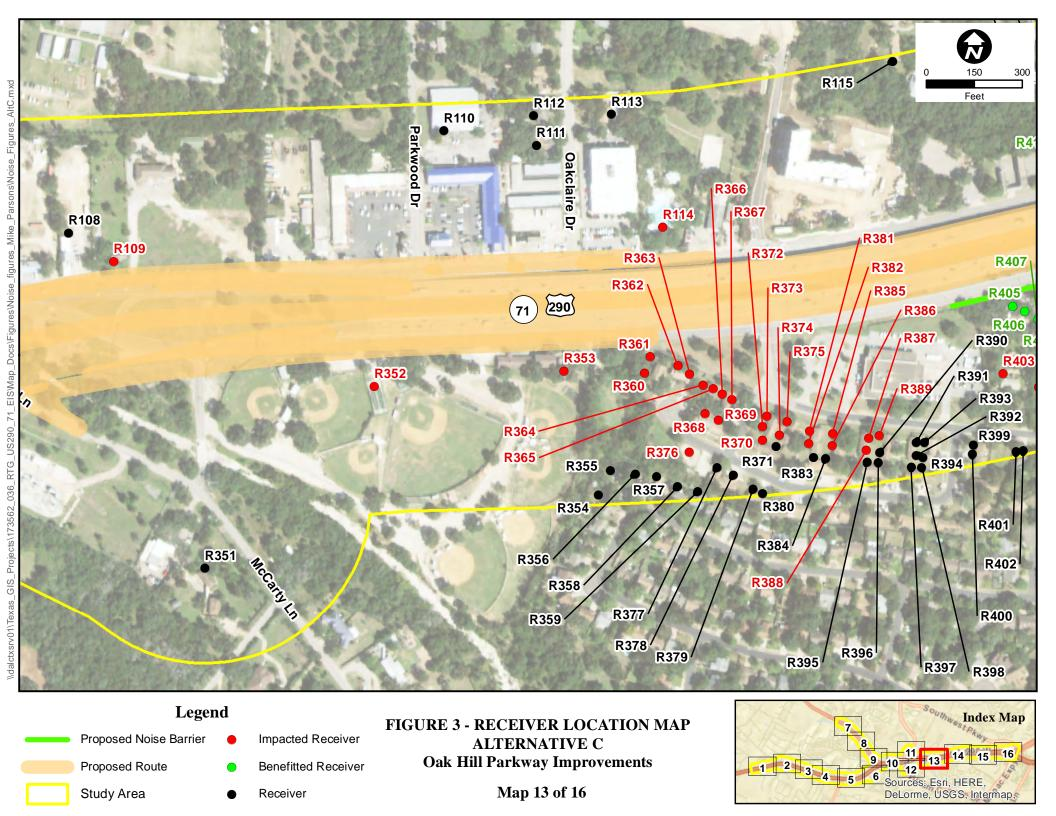


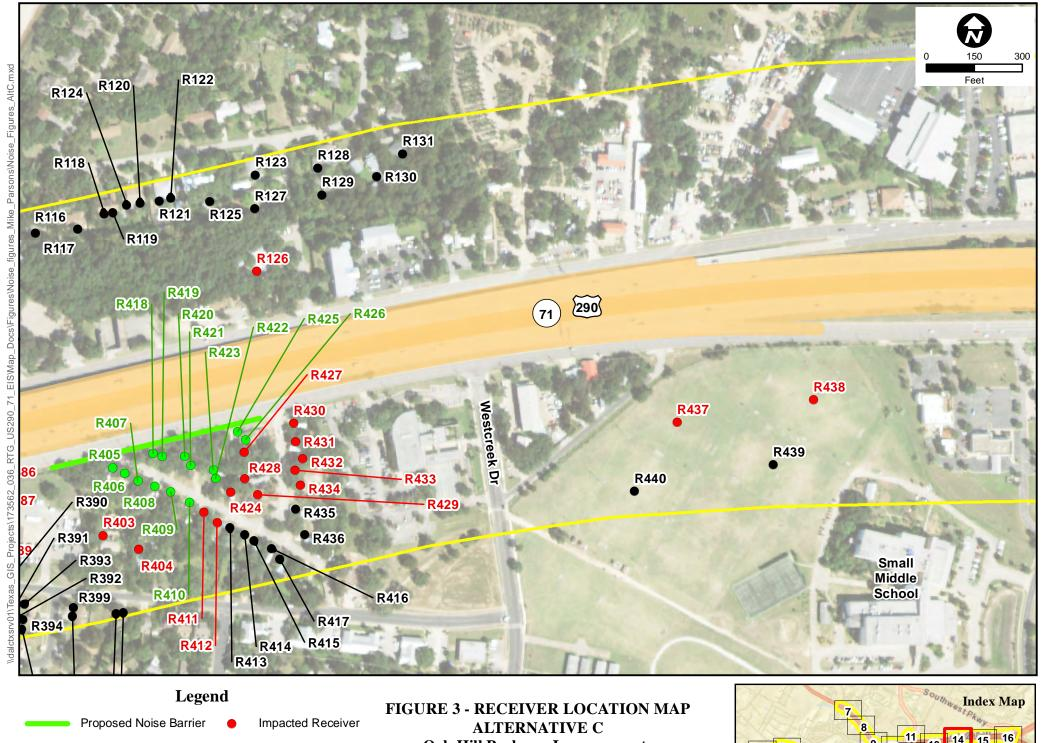


Proposed Noise Barrier Proposed Route Benefitted Receiver Study Area FIGURE 3 - RECEIVER LOCATION MAI ALTERNATIVE C Oak Hill Parkway Improvements Map 11 of 16









DeLorme, USGS, Intermap,

Proposed Noise Barrier

Proposed Route

Proposed Route

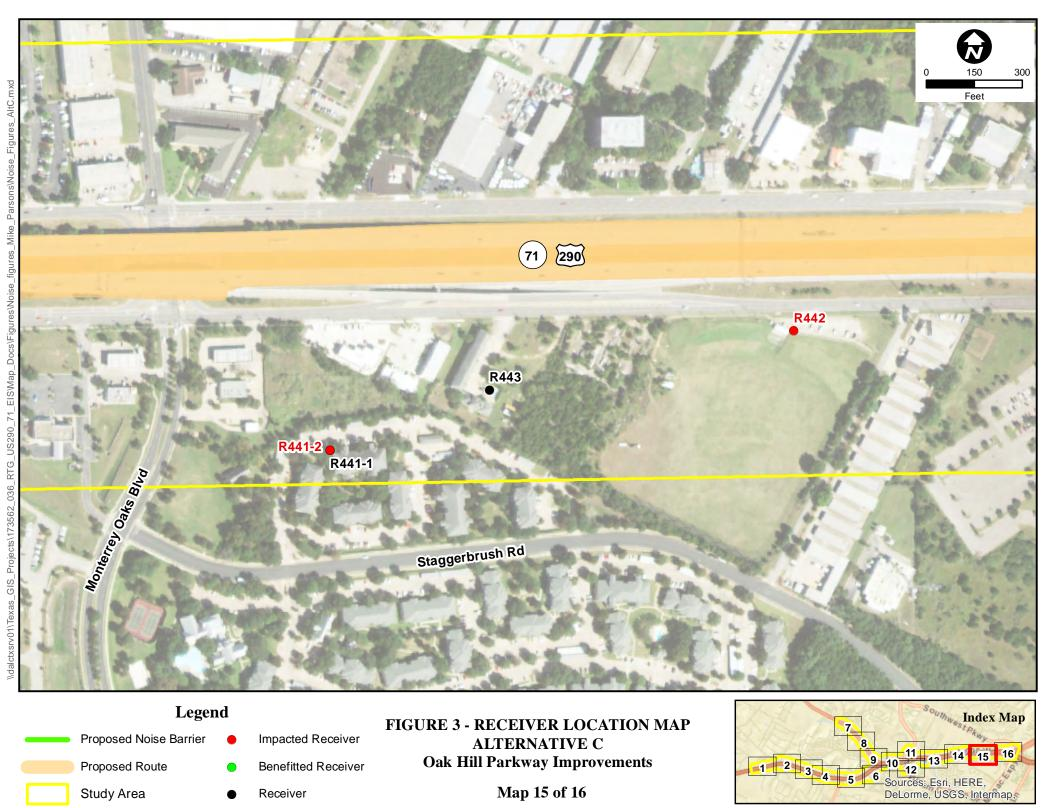
Benefitted Receiver

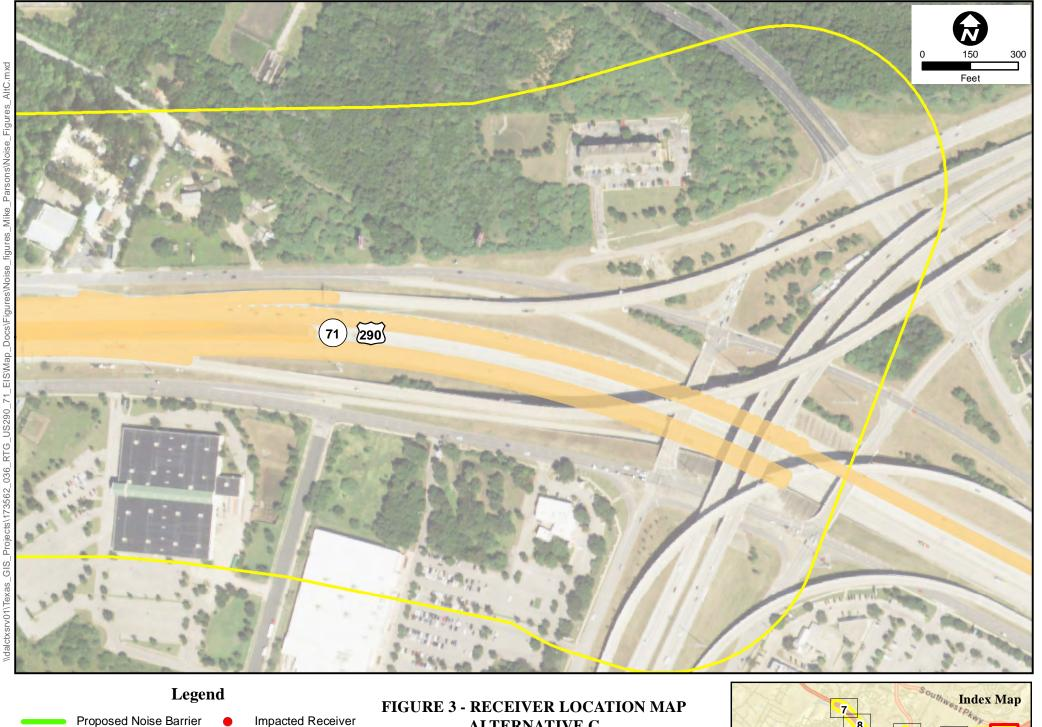
Study Area

FIGURE 3 - RECEIVER LOCATION MANALY
ALTERNATIVE C

Oak Hill Parkway Improvements

Map 14 of 16





Proposed Noise Barrier

Proposed Route

Benefitted Receiver

Study Area

Impacted Receiver

Benefitted Receiver

Benefitted Receiver

ALTERNATIVE C

Oak Hill Parkway Improvements

Map 16 of 16