Oak Hill Trails Association

Connecting People and Places

Who We Are

- Volunteer Group Formed during the Neighborhood Planning Process
- 501c3 under the Austin Parks Foundation (contribute on line)
- Neighbors Looking for Connectivity in Hike and Bike Trails or Sidewalks
- Goal is to Expedite the Process for All types of Trails in the Oak Hill Area

Hike / Bike Trails

- Three Types of Trails
 - Natural Dirt / Grass
 - Crushed Rock
 - Hard Surfaces, Concrete

Natural Dirt and Grass Trails

- Trails of Convenience
- Usually Alongside Creeks


 e.g. Barton Creek / Slaughter Wildlands
- Very Natural / Few Improvements
- Inexpensive to Create / Maintain
- Usually Narrow / Passage is Difficult
- May be Hazardous with Roots and Rocks jutting out / not ADA



Crushed Rock Trails

- Composed of Crushed Limestone or Granite
- Good for both Bikes and Hikers
- Okay for Strollers and Wheel Chairs
- Wider so that people can pass each other
- Improved so roots and rocks do not cause tripping hazards
- More Maintenance Required
- Moderate Cost at \$2 to \$4 per sq foot or about \$125,000 per mile





Multi Use Trails (MUTs)

- Hard Surfaces Concrete or Asphalt
- Used for Alternative Transportation
- Easily used by all people / ADA
- Expensive to Design and Install -\$20 / sq ft or about \$1 million per mile.
- Usually 10 to 14 feet wide
- Low Maintenance



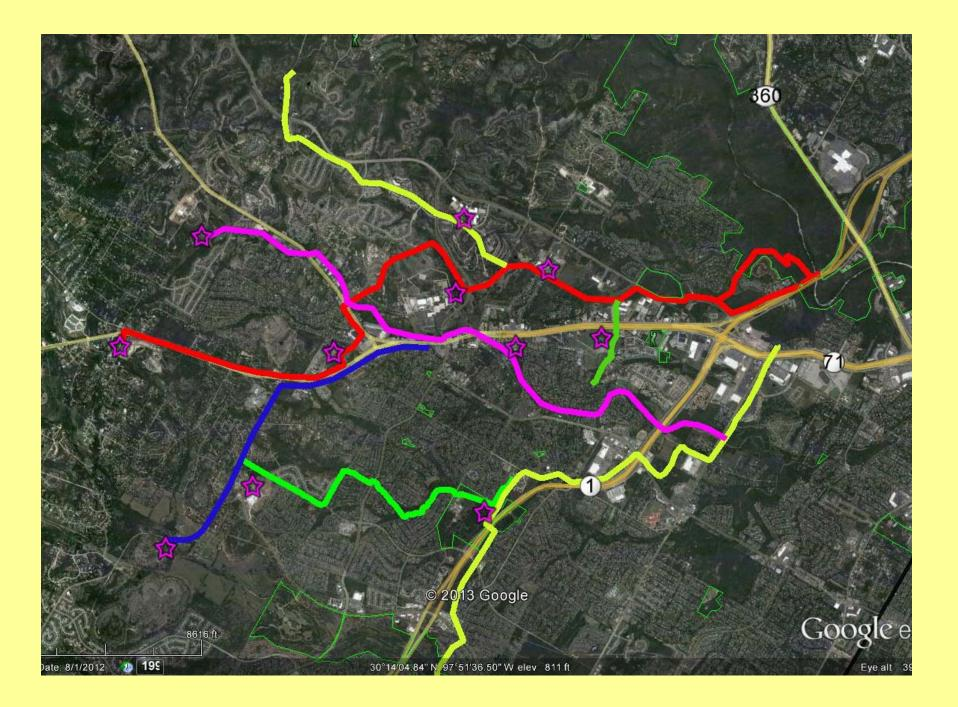
Multi Use Trails



Multi Use Trails



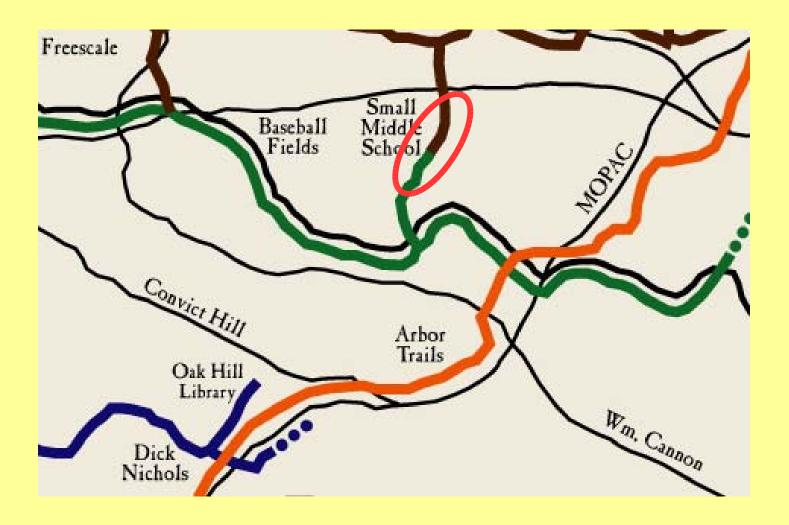




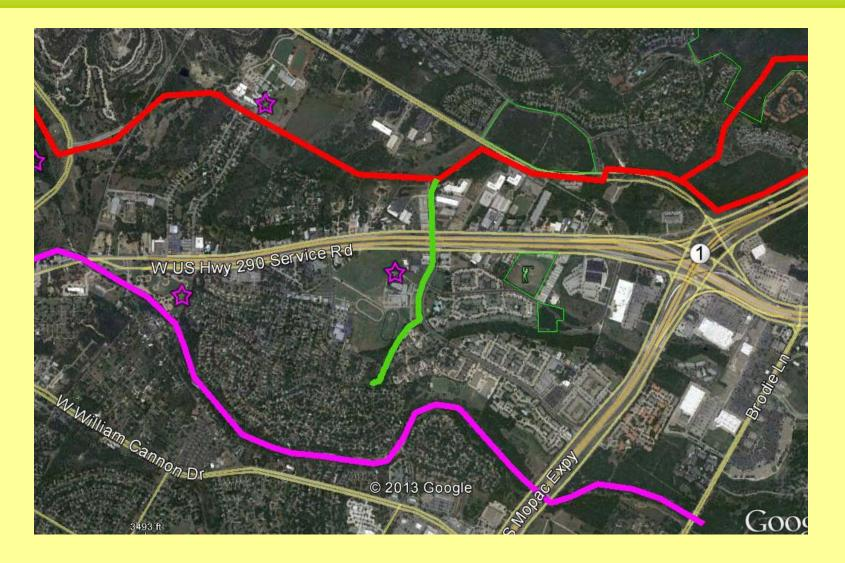
Projected Oak Hill MUTs

- Brush Country Completion (BCC)
- Nichols to West Davis Trail (N2Davis)
- Williamson Creek Trail (WCT)
- Y to Barton Creek Trail (YBC)
- Y to Slaughter Creek Wildlands (Y2Wild)

Brush Country Completion



Brush Country Completion




Brush Country Completion

- Connectivity Trail between the end of Brush Country and Hwy 290 West
- On City Right of Way
- Next to Small Middle and Patton Elementary School
- Current Bike Lanes Dead End on Brush Country
- City once planned to connect a concrete Multi Use Trail
- Requires a small bridge over Drainage



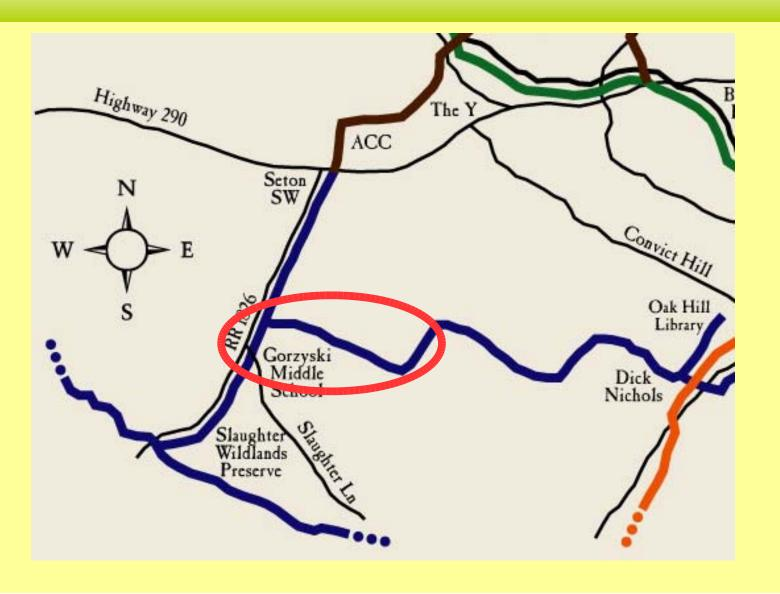
Brush Country Nature Trail



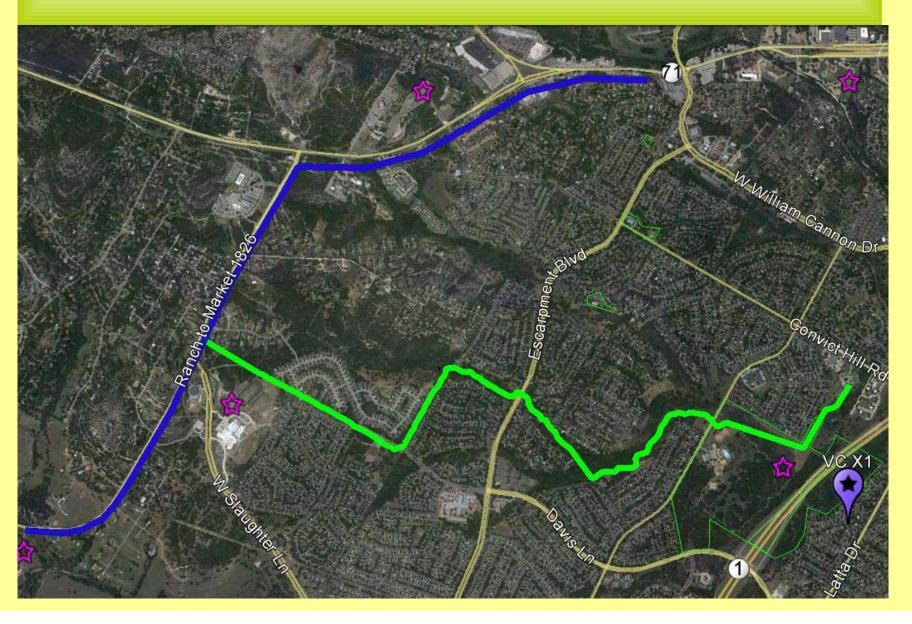
Westcreek Natural Trail



West Davis Lane Extension



West Davis Lane Extension



Violet Crown Trail to West Davis Lane / FM1826

- Connects the Violet Crown Trail, through Dick Nichols, to West Davis Lane, to FM 1826, then north to Hwy 290 West
- West Davis Lane Connection Would be on City ROW
- Next to Grotzsky Middle School
- Current Bike Lanes Dead End on Davis Lane

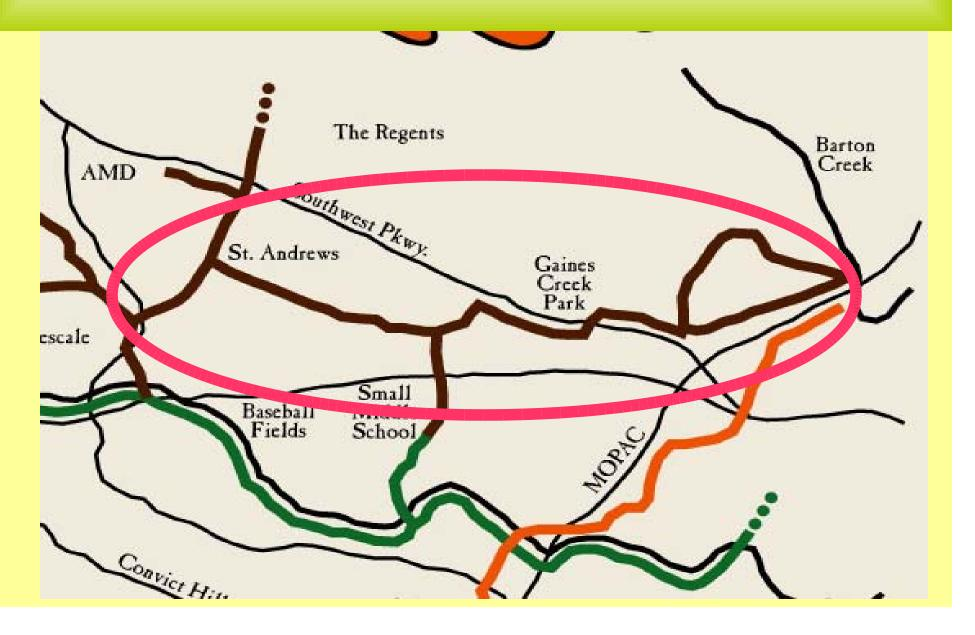
Current Site – City ROW on the West Davis Trail



Current Site – City ROW on the West Davis Trail



The "Y" to Barton Creek (YBC)



The "Y" to Barton Creek (YBC)

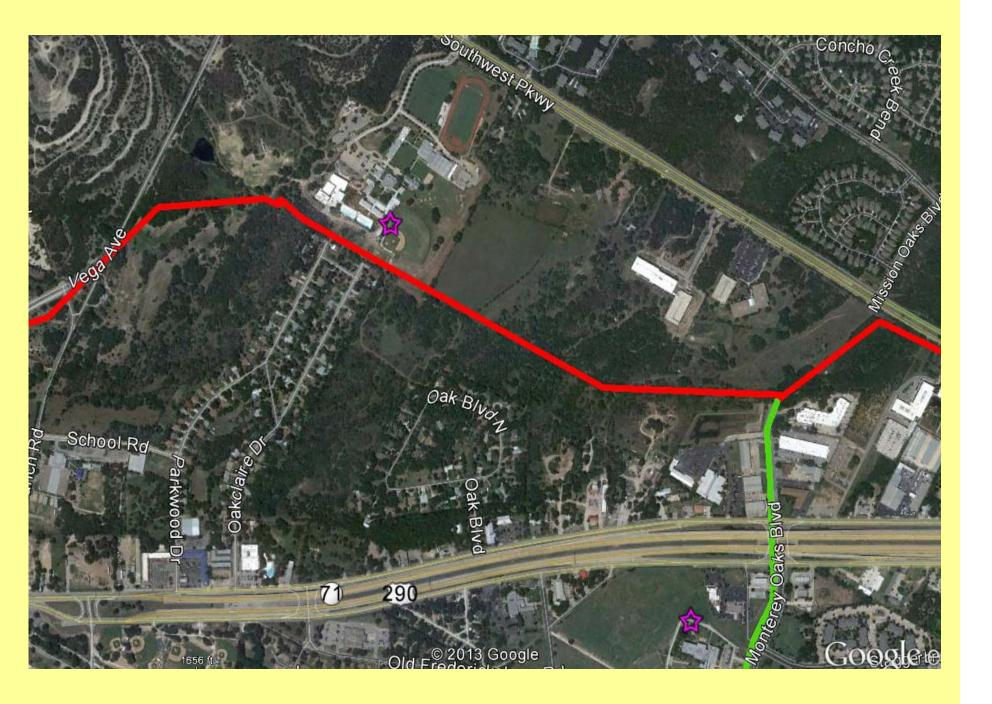


The "Y" to Barton Creek Trail

- Connects the new Barton Creek Bike / Pedestrian Bridge to the Y at Oak Hill and ACC
- Connects MoPac to SW Parkway to Industrial Oaks, possibly Park Lane, Wm Cannon, and Hwy 71
- Public Private Partnerships (P3) with a big section of land donated through recreational easement or conservancy
- Beautiful Potential for Commuter Bikes, Runners, Walkers, and Recreational Bikes
- Would be a Huge Asset for Oak Hill Connectivity

YBC Trail Scouting

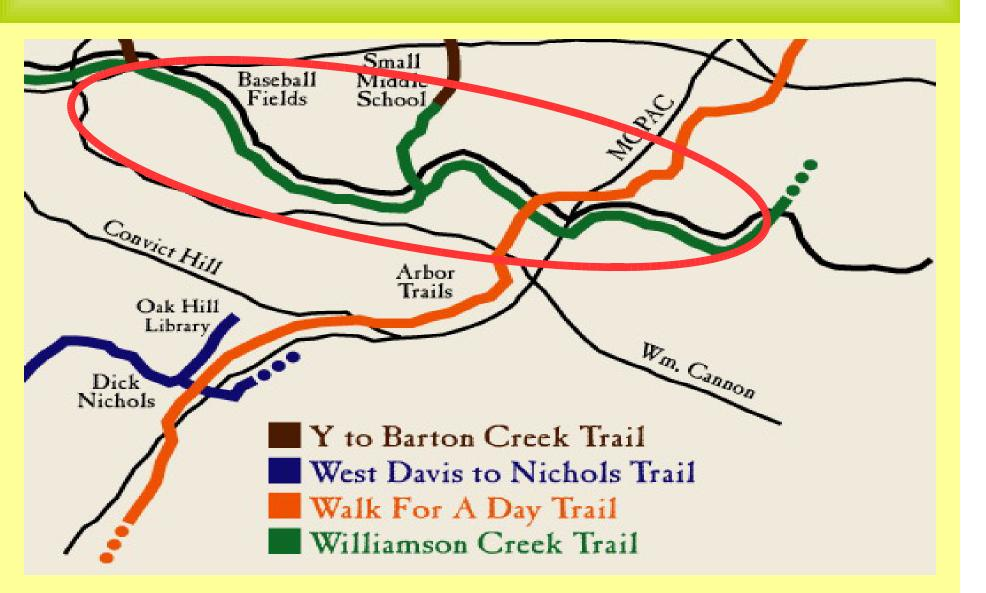




St. Andrews Property

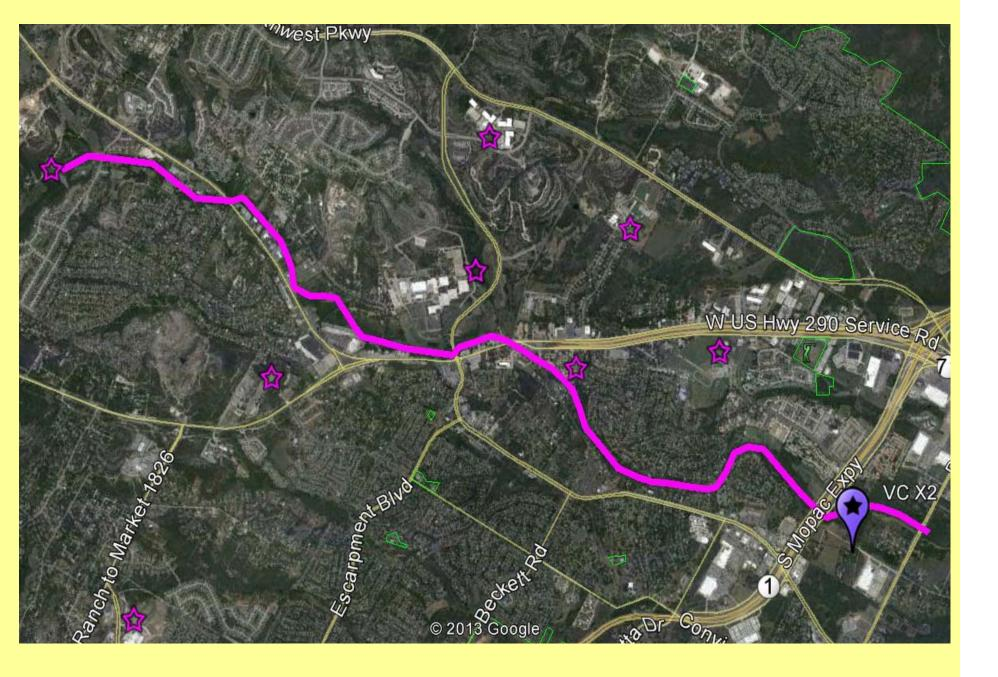


Wm Creek West Park Trail



Williamson Creek Trail (WCT)

- Connects the Walk For a Day Trail to Brush Country and the Y
- Connects MoPac to Hwy 290 and
- to Hwy 71
- Mostly Owned by City of Austin
- The Creek Drains Quickly
- Beautiful Potential for both Bikers and Runners / Walkers



Wm Creek West Trail



Wm Creek West Trail



Along the Oak Hill Parkway Corridor – Many Opportunities

- YBC Commuter MUT between Barton Creek / MoPac and Hwy 290 /Hwy 71
- Y2Wild Commuter on FM1826
- Brush Country MUT between Wm Cannon and Hwy 71 / 290
- WCT MUT connects MoPac to Hwy 71
- Sooner is Better than Later !!



www.oakhilltrails.org oak hill trails association